REVIEW



Causes and consequences of tipping points in river delta social—ecological systems

Emilie Cremin , Cai J. T. Ladd , Thorsten Balke , Sumana Banerjee , Ly H. Bui, Tuhin Ghosh , Andy Large , Hue Thi Van Le, Kien V. Nguyen, Lan X. Nguyen , Tanh T. N. Nguyen , Vinh Nguyen, Indrajit Pal , Sylvia Szabo, Ha Tran, Zita Sebesvari , Shah Alam Khan, Fabrice G. Renaud

Received: 20 May 2023/Revised: 30 November 2023/Accepted: 26 December 2023 © Crown 2024

Abstract The sustainability of social–ecological systems within river deltas globally is in question as rapid development and environmental change trigger "negative" or "positive" tipping points depending on actors' perspectives, e.g. regime shift from abundant sediment deposition to sediment shortage, agricultural sustainability to agricultural collapse or shift from rural to urban land use. Using a systematic review of the literature, we show how cascading effects across anthropogenic, ecological, and geophysical processes have triggered numerous tipping points in the governance, hydrological, and land-use management of the world's river deltas. Crossing tipping points had both positive and negative effects that generally enhanced economic development to the detriment of the environment. Assessment of deltas that featured prominently in the review revealed how outcomes of tipping points can inform the long-term trajectory of deltas towards sustainability or collapse. Management of key drivers at the delta scale can trigger positive tipping points to place social-ecological systems on a pathway towards sustainable development.

Keywords Cascading effects · River deltas · Social–ecological systems · Sustainable development · Systematic literature review · Tipping points

INTRODUCTION

Published online: 13 April 2024

Anthropogenic impacts on the environment are reaching a point where the Earth's biosphere systems are passing

Supplementary Information The online version contains supplementary material available at https://doi.org/10.1007/s13280-023-01978-2.

dangerous tipping points (Lenton et al. 2008; Rockström et al. 2009; Willcock et al. 2023). Once these points are crossed, the climate that has supported a stable environment throughout human existence begins to break down (Steffen et al. 2015a, 2015b). There is evidence that several global climate-related tipping points, including the collapse of glaciers, melting of carbon-rich permafrost, and coral die-off, have already been crossed (Armstrong McKay et al. 2022; Kemp et al. 2022). But climate change is just one of the many drivers of risk. Many new risks emerge when and where our physical and natural worlds interconnect with human society (Eberle et al. 2023). The risk of reaching tipping points becomes more likely when compounding and interconnected drivers of tipping points such as groundwater depletion, saline water intrusion, decline in sediment deposit, land conversion, and increased pollution in river deltas, are considered (Hillebrand et al. 2020; O'Connor et al. 2021; Eberle et al. 2023; Willcock et al. 2023). The likely consequence of crossing these tipping points are coastal erosion, loss of land and livelihoods, water and food insecurity and ultimately mass displacement of people (Berchin et al. 2017; McLeman 2018; Adams and Kay 2019; Lincke and Hinkel 2021) that will undermine global efforts towards achieving the UN Sustainable Development Goals (SDGs) for bringing about positive outcomes for humankind (Szabo et al. 2016a).

Complex social–ecological systems (SESs) of the world's mega-deltas (i.e. deltas with areas above 1000 km² according to Syvitski et al. 2022), are at the frontline of climate and environmental change and could be particularly prone to tipping points and their negative consequences. Approximately 339 million people now live in deltas (McCracken and Wolf 2019; Edmonds et al. 2020) and these landforms produce a significant proportion of the



world's food (Renaud et al. 2013). The rapid rise in human population and associated demand for resource extraction combined with major biodiversity loss has dramatically altered delta environments, triggering environmental degradation (Kuenzer and Renaud 2012; Moder et al. 2012; Best and Darby 2020), loss of livelihoods (Hill et al. 2020; Kuenzer et al. 2020), and *in extremis* could lead to the potential collapse of intertwined delta SESs (Renaud et al. 2013; Best 2019; Edmonds et al. 2020). Wang et al. (2012) argue that there is a need to anticipate tipping points, or critical transitions, in social—ecological systems; it is imperative to understand better how anthropogenic and naturogenic activities instigate large-scale change in river deltas, and whether these changes threaten the crossing of irreversible tipping points (Norgaard et al. 2021).

In the context of SESs, tipping points can be defined as a breakpoint between two system states which can be reached when major and controlling variables of an SES no longer support the prevailing system and the entire system shifts to a new, distinct state defined-by a new set of boundary conditions (Renaud et al. 2013; Milkoreit et al. 2018). In river deltas, tipping points have been described as operating over vastly different scales of space and time—from the rise and fall of sea levels over geological timescales driving transitions in coastal delta habitats (Lenton et al. 2008; Törnqvist et al. 2020) to the scale of individual's decisions on whether to stay or migrate in the face of disturbance (Milkoreit et al. 2018; Winkelmann et al. 2022). One widely reported current tipping point in Asian deltas is the widespread conversion of rice paddies to shrimp ponds over the last two decades. Whilst the conversion of rice paddy to shrimp pond is comparatively simple in land-use terms, reversion to rice paddy is made extremely difficult by subsequent salinisation of water and soil to the point where rice cannot grow. Once the new 'aquaculture' state is established, the controlling variables that govern the new state (i. e. salinisation) are largely irreversible (Dang 2020; Kruse et al. 2020). However, an actor's position and perception of whether a tipping point is positive, or negative is subjective, nuanced, and may change over time. Transitions to aquaculture, for example, have resulted in the short-term positive economic boom that shrimp production provides (Lebel et al. 2002) versus long-term negative decline in rice production and availability of freshwater due to salinisation of soil and water (Renaud et al. 2015). Rising population densities, increased urbanisation or crop production have led to a capital gain in many deltas (Garschagen et al. 2011; Loucks 2019; Kuenzer et al. 2020).

Since the development of tipping point theory and the demonstration of their existence in social–ecological systems (Holling 1973; Garschagen 2010; Lenton 2011; Nuttall 2012), there has been a rapid increase in research efforts to document tipping points in the world's river deltas

(Milkoreit et al. 2018; Lauerburg et al. 2020). Here, we present the first systematic review of the literature to identify the causes and consequences of delta-specific tipping points, thereby addressing a significant knowledge gap for these highly important yet highly vulnerable environments. By understanding *why* tipping points happen—and potential trajectories towards them i.e. *how*—steps can be taken to help promote transformations that benefit delta ecosystems and societies and avoid ones that harm them (Moore et al. 2014; van Ginkel et al. 2020; Winkelmann et al. 2022). The aims of this global review are to identify the causes, consequences, and nature of tipping points occurring within river delta SESs and identify key recommendations to both avoid the negative tipping points and enhance positive ones.

METHODS

Literature review

This paper comprises part of the research programme of the UKRI GCRF Living Deltas Hub (2019–2024) project and was specifically designed as a unique knowledge co-production exercise involving researchers on an equitable (gender, regional appartenance and career stage) basis. Web of Science and SCOPUS databases were used to identify peer-reviewed literature on social-ecological tipping points in river deltas published from 01/01/1989 to 19/10/21. The review includes all study types (including reviews, numerical models, and commentaries). All papers chosen for inclusion had to explicitly examine tipping points in social, ecological, or coupled social-ecological systems of the world's river deltas. Given that multiple terms exist to describe tipping points across disciplines, we used keywords identified by Milkoreit et al. (2018) in our keyword search (Appendix SM1.a.). We used three levels of screening (title, abstract, and full text) to identify appropriate papers for this review. At each level, papers were excluded if they did not consider social-ecological tipping points in river deltas, either directly or indirectly, and were in a language other than English. We recorded the number of studies included or excluded in the analysis, and the reasons for exclusions according to the Preferred Reporting Items for Systematic Reviews and Meta-Analyses (PRISMA) Statement (Moher et al. 2016) (Appendix SM1.b.). Of the 4560 papers identified in the initial keyword search, 77 were selected for qualitative synthesis.

Data extraction

From the articles selected for qualitative synthesis, we extracted the year of publication, delta location, the temporal and spatial domain of the study, the tipping point described, the lead-up root causes of the tipping point, the

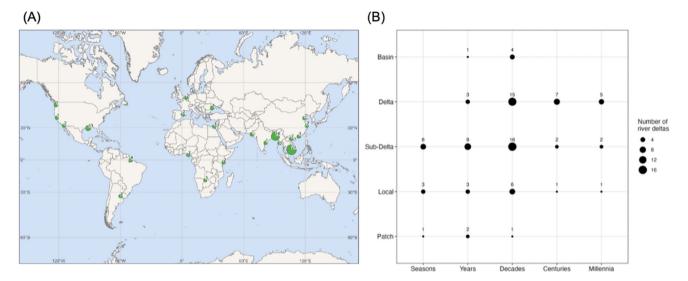


Fig. 1 Locations of river deltas where tipping points have been described (A). Location of the river deltas and number of papers select for each delta over which tipping points were studied (B). The numbers and size of points relate to the number of times a delta is featured in the review from the scale of a patch (ecosystem) to the scale of a river basin, and from seasons to millennia

consequences of the tipping point, whether those consequences were described as negative or positive, and any recommendations made on avoiding negative or promoting positive tipping points. A unique record was created when articles considered more than one tipping point or delta.

Each record was assigned a unique spatial ("Patch", "Local", "Sub-Delta", "Delta", or "Basin") and temporal ("Seasons", "Years", "Decades", "Centuries", or "Millennia") domain. Keywords relating to the cause, tipping point, and consequence were standardised. For example, "salinisation" was used as the standard term, which included "salinity intrusion", "saline intrusion", and "salinization". Keywords were chosen after reading the papers and allocating delta-relevant information into categories, according to common themes within the causes ("Social", "Ecological", "Environmental"), tipping points ("Systemic", "Governance", "Hydrological", "Food production", "Flood management"), and consequences ("Positive", "Negative", "Both") categories. Flows between causes, tipping points, and consequences were also noted per record, enabling the often-hierarchical connections between keywords to be delineated. For example, a hierarchical chain may be "climate change sea level rise salinisation [causes], agriculture aquaculture [tipping point] economic growth [consequence]". Counts of the number of times a keyword featured in a record (nodes), and the number of times a unique connection existed between nodes (links) were recorded.

Each paper was reviewed by at least two GCRF Hub coauthors from different regions, gender and career stage, and records were considered finalised once both co-authors agreed on the entries. To standardise data entries, the two lead authors performed a quality check on all reviewed papers to assign causes, tipping points, and consequences to each category. Papers used in the review are cited by a unique identifier number (see column "ID" of the reference list in Appendix SM2).

RESULTS

General overview

The number of studies examining tipping points in river delta social-ecological systems has grown rapidly since 2005 (Appendix SM1.c.). The earliest paper contained in the literature review was Admiraal et al. (1989) after the formal concept of tipping point theory was described by Holling (1973). The subsequent rise in publications, starting from the mid-2000s, likely coincided with the seminal work of Scheffer and Carpenter (2003) on detecting tipping points. Deltas featured in this review had global coverage. Twenty-two deltas were analysed, and the Mekong River Delta (MRD) (n=24), Ganges-Meghna-Brahmaputra (GBM) (n=16), and Mississippi-Atchafalaya-Wax (MAW) (n=10) mega-deltas had the highest representation in the literature (Fig. 1a). Studies considered tipping points across a range of spatial and temporal scales, with most studies describing tipping points at decadal and sub-delta to delta scales (Fig. 1b).

Characterising tipping points

A total of 36 major tipping points were identified (Fig. 2). Tipping points frequently described systemic shifts (e.g. Holocene-modified to Anthropocene delta state), changes



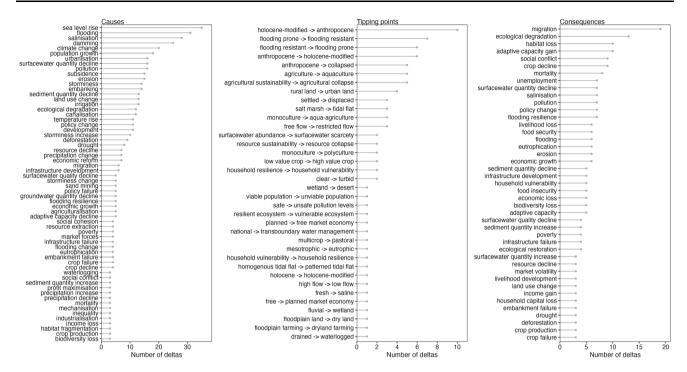


Fig. 2 Frequency of cause, tipping point, and consequence keywords cited in this review. Only keywords that were mentioned three times or more for cause and consequence are shown. See Appendix SM2 for a complete list

in flood management (e.g. flooding prone to flooding resistant), and land-use change (e.g. agricultural sustainability to agriculture collapse).

Systemic shifts represented the cumulative effect of human and ecological modifications to SES processes operating at larger (sub-delta to basin) scales. The transformation from a 'Holocene-modified' to an 'Anthropocene' state, for example, was characterised by a net human control driving SES processes, such as the reduction in sediment delivery leading to increased land subsidence and rapid coastal erosion (see references of paper IDs 22, 43, 44, 46, 49, 57, 58, 60, 61, 66 in Appendix SM2). Transformations from 'Anthropocene' to 'Holocene-modified' states in the other direction were also reported, such as through the restoration of wetlands and rivers (53, 35, 31, 44, 38, 8). Transitions in flooding risk and management represented 'flooding resistant' transformations, represented by measures taken to protect against flooding such as the construction of defences (4, 7, 26, 32, 40, 51, 59). Shifts to 'flooding prone' were represented by cases when embankments were breached, changes to river and intertidal geomorphology which caused flooding (19, 20, 33, 41, 65, 76), or where rivers became restricted (62, 68, 69) and saltmarshes transitioned to tidal flats (21, 37, 55) leading to increased flood risk. Several studies also reported major land-use transitions such as regime shifts from agricultural sustainability to agricultural collapse (23, 30, 34, 56, 67), agriculture to aquaculture (2, 3, 47, 48, 77), rural to urban land (24, 71, 87, 88), monoculture to aquaculture (82, 17,

18), or monoculture to polyculture (13, 39). Another important transition, frequently described, included a shift from settled livelihoods to displacement or migration (72, 79).

Causes of tipping points

A total of 62 tipping point drivers were identified (Fig. 2: keywords that appeared three times or more). Tipping points were often caused by a cascade of drivers and were grouped into geophysical, ecological, and anthropogenic classes (Fig. 3).

The three main tipping point drivers were sea level rise, flooding, and salinisation. Climate change impact was identified as the most common root cause of many tipping points, with temperature rise (25, 34, 46, 50), precipitation change (24, 26, 53), increase in storminess (24, 19, 20, 44, 53, 72, 74, 75), sea level rise (2, 3, 9, 13, 23, 24, 26, 34, 35, 39, 19, 20, 44, 46, 50, 53, 64, 72, 77, 82), coastal and river flooding (3, 7, 19, 20, 23, 26, 32, 34, 35, 38, 40, 42, 43, 44, 53, 60, 61, 66, 72), and drought (13, 26, 44) being frequently reported. Geophysical and climate drivers were reported to cause cascading effects that eventually triggered a tipping point in the delta in question. For example, temperature rise leading to drought (26, 44, 46), and drought leading to a decline in crop yield (86), agricultural collapse (34), or soil salinisation (3, 61).

Proximate causes of tipping points were frequently related to changes in water availability (2, 3, 9, 12, 17, 28,



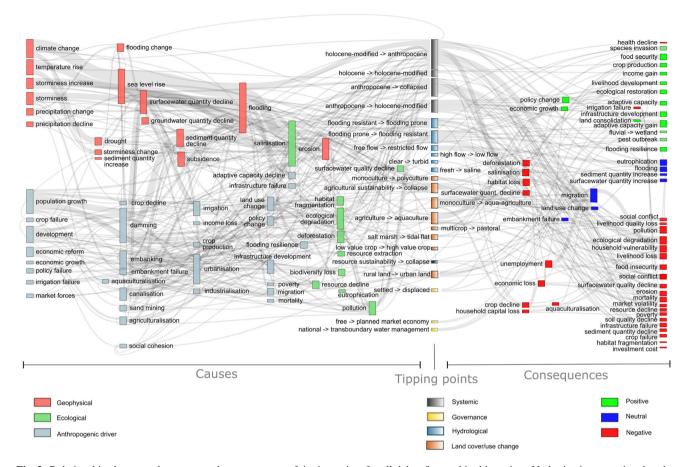


Fig. 3 Relationships between the causes and consequences of tipping points for all deltas featured in this review. Node size is proportional to the number of times the keyword was cited per record. Dashed lines represent feedback loops

52, 73) and sediment flux (3, 8, 10, 11, 17, 26, 49, 50, 60, 85). Whilst soil erosion in the river basins has provided the sediments to the deltas (McNeill et al. 2017; Lenard et al. 2020), sediment eroded due to human actions on the slopes in recent times (Nienhuis et al. 2020) is compensated by sediment retention due to dams (Darby et al. 2015; Dunn et al. 2019). Consequently, many river deltas across the globe are sediment-starved and have seen a reduction in their size (Hoitink et al. 2020; Scown et al. 2023; Zăinescu et al. 2023).

Urbanisation, infrastructure development, and economic growth were frequently represented as anthropogenic causes of delta SES tipping points (Figs. 2, 3). Economic opportunities driven by market forces (78), economic reform (39, 82, 83), and management and policy successes and failures (18, 29, 48, 59, 64, 70, 77, 81, 86) were recorded as leading to rapid urbanisation in deltas (50, 64, 77). Land-use transformations were often caused by changes in flood management practice (46, 58, 60, 61, 66). Urbanisation is frequently linked to hydraulic development (dams, embankments, dikes, and canals for irrigation or drainage). These infrastructures allow industrialisation (12, 28, 70) which involves migrations (9, 87, 88).

Development of deltas has resulted in land-use change (22, 39, 43, 49, 57), intensification of agriculture (70, 82), and extension of cultivated areas over previously non-cultivated lands (agriculturalisation) (6, 39, 82) directed at resource extraction (50), economic growth (56) and population growth. These activities have culminated in the retention, diversion and disruption of water and sediment flux (3, 17, 18, 26, 49, 50, 53, 60, 82), degradation of ecosystems (32, 38, 77), erosion (11, 21, 31, 38, 49, 53, 60, 64), and salinisation (2, 3, 8, 9, 10, 13, 16, 17, 18, 24, 39, 74, 77), acidification (39,50), pollution (50, 57) and subsidence (10, 11, 21, 26, 49, 82) of the delta, triggering tipping points.

Construction of new infrastructure and failure of existing ones (4, 8, 24, 26, 59) both resulted in tipping points. Changes in market forces, sometimes because of economic development, led to price decline (86). The migration of agricultural workers to urban areas, and subsequent urbanisation of the delta, supported the development of the economically attractive aquaculture sector (9). The intensification of aquaculture depended on infrastructure development (39) including the construction and maintenance of canals initially installed to improve water

management for irrigation, whilst elsewhere embankments were a common engineering solution to ensure the protection of cultivated areas (3, 9, 11, 17, 18, 22, 39, 43, 68, 69) and settlements (11, 19, 20) from natural hazards.

Consequences of crossing tipping points

Our review highlighted 43 consequences following tipping points (Fig. 2; keywords that appeared three times or more). Consequences were also observed as cascading, with positive, negative, or neutral outcomes as defined by the authors featured in this review (Fig. 3). The most frequently cited consequences of tipping points were migration and ecological degradation, followed closely by habitat loss, adaptive capacity gain, social conflict, and crop decline. The general trend in the papers reviewed was of positive economic (economic growth, income gain) and social (adaptive capacity gain, food security, flooding resilience) gain versus negative ecological (deforestation, habitat loss, ecological degradation) and environmental quality decline (salinisation, surface water quantity decline, pollution) decline. This pattern was not systematically observed, however, as consequences of tipping points were often connected (e.g. economic growth vs. economic loss; crop production vs crop decline; food security vs food insecurity).

Regime shifts and feedback loops

The key feedback loops comprise processes leading to, and resulting from, tipping points and consequent regime shifts as these either stabilise or destabilise the state of an SES. A range of ecosystem-scale feedback loops were found in the literature and social systems and ecosystems were seen to be exposed to different levels of environmental or economic stress, including multiple components (see SM2, Fig. 4). For example, soil salinisation leads to land-use change (46, 47, 49, 61, 72) and land-use change results in further salinisation. Feedback loops were identified in both ecological (e.g. climate, water, salinity) and social (e.g. farming production and subsidy) components of river delta SESs.

In Fig. 4 we present the trends of a selection of variables (sediments, freshwater, rice cropping, shrimp aquaculture and salinity intrusion) identified in the literature review as major indicators sensitive to anthropogenic actions and involved in regime shifts (4, 77). Figure 4 starts with a seasonal cycle involving the variation in freshwater and sediments carried by the river discharge (Fig. 4A). Figure 4 then illustrates how human intervention started to modify the initial "delta dynamic metastable equilibrium" and to divert the cycles from their seasonal trajectories (Fig. 4). When dams appear on the river network, river flow and

sediments are retained by the dams, especially during the dry season. Consequently, many deltas are deprived of sediments which in turn leads to coastal erosion and a loss of marshland and mangroves (38, 47, 50); see also (Biggs et al. 2018).

Other variables were also identified by the authors (Appendix SM1.d) as contributor to regime shifts, some pathways leading to social-ecological resilience. For example, change in water temperature variable leads to a change in riverine species composition and involves a consequent shift in farming systems (4, 23), see also Pham et al. (2018). A rise in salinisation leads to a decrease in drinking water sources and has an adverse impact on health and well-being (28, 74, 75). These are major feedbacks that also impact dominant agricultural practices: rice cropping or shrimp aquaculture farming. After crossing the t2 threshold (Fig. 4) the regime shifts with feedback loops, with a major decline in social well-being and ecological functionalities lead to the system's collapse (Fig. 4). The feedback, here the increased production of shrimp, leads to a sudden decline of rice crops which used to be cultivated at the same place. This illustrates how feedback responds to sudden collapses of SESs; here the collapse of rice cultivation and at the same time the decline in freshwater (10, 15, 23, 30, 74, 75, 77), see also Suding et al. (2004) and van de Leemput et al. (2016). The existence of multiple positive feedback loops in the SES inevitably leads to the significant loss of social-ecological resilience with an irreversible collapse of biodiversity, ecosystem goods and services and human well-being (77). Therefore, it is of major importance to anticipate feedbacks, which operate as loops further regulating social-ecological system dynamics and playing a significant role in social-ecological resilience (77); see also (Biggs et al. 2018). Adaptations are still possible (Fig. 4D) with major efforts invested by human societies to regulate their impacts on the earth system and avoid unwanted feedback (85, 60), see also Dearing et al. (2014, 2015).

Delta tipping point causes, impacts and consequences as exemplified by the top three cited deltas in the reviewed literature

The MRD, GBM, and MAW Deltas (see Appendix SM2: Review) were featured most frequently in the review (Fig. 1). For these three mega-deltas, tipping point causes, impacts and consequences were compared (Fig. 5).

Differences in tipping point impacts were apparent between deltas. The consequences of tipping points are mostly negative, with the top three cited being migration, ecological degradation, and habitat loss. Key differences in potential (i.e. predicted) tipping points emerge between the MRD, GBM, and MAW Lake deltas. These potential

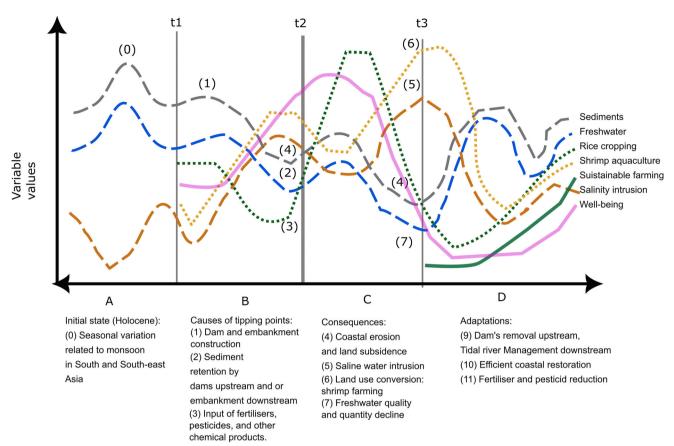


Fig. 4 Feedback loops and regime shifts in River delta's Social-ecological systems. Examples from South and South-east asian river basins coastal areas: t1 start of anthropogenic interventions on the earth system in the Holocene. t2 When multiple processes combine and result in compounded tipping points. t3 Start of the adaptation process and resilient transformation. (A) Prior to t1, water flow, sediment discharge and salinity intrusion are related to the seasonality. The salinity intrusion rises during the dry season and declines during the monsoon (0). (B) Between t1 and t2, the seasonality still occurs, but it is modified by the construction of dams and embankments (1). The system began degrading due to increased unsustainable human interventions. The consequence leads to tipping points: t2. (C) After crossing the t2 threshold, we observe a regime shift with feedback loops: Sediments retained by infrastructures (2) lead to coastal erosion (4). Water retained by infrastructure (2) leads to increased salinity intrusion (5). Input of fertilisers, pesticides, and other chemical products (3) leads to water quality decline (7). Moreover, salinity intrusion is enhanced by the increase exacerbated by the land-use conversion from rice cropping to shrimp farming. Social well-being may improve at the outset, but decline with the decline of ecological functionalities and the loss of ecosystem services. (D) If a social reaction takes place at t3 then the implementation of integrated sustainable environmental management, including dam removal (9), efficient coastal restoration (10), and reduction of fertilisers (11) can potentially lead to adaptation and resilience

tipping points are typically related to flood impacts in the MRD (Fig. 5A), damaging systemic changes in the GBM (Fig. 5B, and both systemic (both adaptive and maladaptive) and flood management-related tipping points in the MAW delta (Fig. 5C). Consequences were seen to be predominantly negative in the GBM delta, with health-related factors being commonly cited (e.g. mental stress, poverty, unemployment, and mortality: Fig. 4B), moreover, these tipping points are related to systemic failures in food security (agricultural sustainability agricultural collapse) and delta-scale state shifts (Anthropocene collapsed, Holocene-modified Anthropocene) (Fig. 5B). For the MAW delta (Fig. 5C), key tipping points occurred in both directions (both Holocene-modified Anthropocene and

Anthropocene Holocene-modified) and flood management (flooding prone flooding resistant and flooding resistant flooding prone) (Fig. 5C). These positive and negative tipping points are found in almost equal proportion because of the social efforts within categories of ecological protection (ecological restoration vs. degradation, habitat connectivity vs. fragmentation, afforestation vs. deforestation), environmental change (surface and groundwater quality/quantity gain vs. loss, sediment quantity gain vs. loss), economic prosperity (income gain vs. loss, employment vs unemployment, livelihood gain vs. loss), and social justice (equality gain vs. loss, adaptive capacity vs. mental stress, cultural preservation vs. loss) (Fig. 5C).






Fig. 5 Relationships between the causes and consequences of tipping points for the top three deltas featured in this review: Mekong (A), Ganges-Meghna-Brahmaputra (B), and Mississippi-Atchafalaya-Wax Lake (C) deltas. Only keywords that were mentioned three times or more are shown. Node size is proportional to the number of times the keyword was cited per record. Dashed lines represent feedback loops

DISCUSSION

Our review found evidence of multiple tipping points being crossed, predominantly at sub-delta/delta and decadal scales. These have driven numerous social, ecological, and

economic system transitions in the world's river deltas. We have evidenced these documented tipping points, their causes, and their consequences on social–ecological systems into categories defined by common properties. Transitions in land use, hydrology, governance, and broader



delta-wide systemic shifts were the result of a cascading chain of anthropogenically-induced geophysical and ecological change in the pursuit of social and economic development—as is often observed in other non-delta SESs (Reyers et al. 2018). We discuss below the key features of tipping points in river delta SESs ("River delta tipping point characteristics and entanglement of multiple drivers at different scales" section), how the consequences of tipping points inform the long-term trajectories of deltas ("Current management practices and long-term sustainability of river deltas" section), and which options are available for managing tipping points ("Recommendations" section).

River delta tipping point characteristics and entanglement of multiple drivers at different scales

As indicated in Section "Results", river delta tipping points were clustered at singular spatial (sub-delta/delta) and temporal (decadal) scales. This is unique compared to other documented regime shifts (Rocha et al. 2018) where tipping points manifested across scales have been typically harder to manage (Tàbara et al. 2022). Therefore, policy intervention targeted at a range of scales will likely have the largest impact in dictating the nature and direction of delta tipping points (see Appendix SM2: Review, R code). For example, large-scale economic, social, water and land management reform (Zevenbergen et al. 2018; Turley and Selden 2019) have been instrumental in triggering multiple tipping points that had both positive (e.g. economic growth, flooding resilience, and ecological restoration) and negative (e.g. freshwater quality decline, habitat loss, and household vulnerability) consequences for the world's mega-deltas.

Consideration of multiple and interacting drivers remains often overlooked in the literature (Lenton 2020). This is especially concerning given that the likelihood of tipping points occurring increases when multiple causes are at play (Willcock et al. 2023), and when positive feedback loops exist within the system (Nguyen et al. 2019a, b), potentially leading to accelerating rates and trajectories of change. Interventions at different scales can also concurrently target multiple drivers, increasing the chances of influencing the outcome of multiple tipping points (Rocha et al. 2015; Lauerburg et al. 2020). In river deltas, multiple drivers frequently led to tipping points. For example, 22 unique and often interlinked proximal causes including surface water quality decline, erosion, and habitat fragmentation were responsible for the large-scale shift in deltas from 'Holocene-modified' to 'Anthropocene' states (See SM2-Nodes).

Whilst multiple tipping point drivers were described here, dominant factors occurring repeatedly including flooding, salinisation, and construction of dams and reservoirs were often responsible for triggering several tipping points throughout delta SESs. By demonstrating how key drivers shape delta tipping points, interventions targeted at these offer pathways to achieving more sustainable delta futures. The drivers of tipping points were also associated with different disciplines of study, spanning cultural studies, hazard management, and ecological literature emphasising the value of a study of this scale involving researchers from the natural and physical sciences, the arts and humanities and the social sciences. A transdisciplinary approach enabled more holistic understanding of the causes, impacts, and consequences of tipping points. Studies have often been discipline-specific, making it difficult to diagnose the causes of tipping points (e.g. Hughes et al. 2013). Our study emphasises that river deltas must be considered as social–ecological systems (Liu et al. 2015) and tipping points are to be properly identified at as early a stage as possible and, thus, managed to the best of our ability.

Current management practices and long-term sustainability of river deltas

Through a series of tipping points, many river delta SESs appeared to be moving incrementally towards a state of unsustainable development that has led to widespread ecological and social degradation in terms of traditional livelihoods (an 'Anthropocene' state). It becomes ever more vital to avoid situations characterised by loss of social cohesion and widespread forced migration (a 'Collapsed' state sensu Renaud et al. 2013).

The MAW delta is seen to have experienced tipping points characteristic of a delta transitioning to a modified state, necessitating balancing environmental restoration with flood risk management and socio-economic development on a path towards sustainable development. Historical river management has reduced sediment supply from flooding, preventing the MAW delta from accreting at rates comparable to sea level rise. This subsidence exposes ecosystems and the delta communities that rely on them to greater coastal flooding risk and is a phenomenon observed in many of the world's deltas such as in the Mekong (35), Nile (21), GBM (9), the Ebro (64), the Rhine-Meuse (8), the Mississippi River deltas (38, 49), see also Twilley et al. (2016). Plans to divert the Mississippi and Atchafalaya rivers and restart sediment deposition within the delta aim to restore a key natural process that would shift the delta to a more sustainable Holocene-modified state over the long term (Xu et al. 2019).

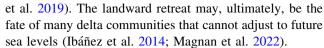


The MRD has undergone major transformations in food production systems with significant impacts on living standards, economic prosperity, traditional food production culture, and environmental health. Whilst several patterns observed were indicative of transitions towards sustainable development (e.g. flooding resilience, income diversification, and reduction in poverty by equality gain), others were indicative of a delta approaching a collapsed state (e. g. salinisation, livelihood loss, and pollution). In April 2022, the Vietnamese government mandated Decision 450 -a policy that sets out the nation's vision for sustainable socio-economic development by 2050 (TVPL, 2023). The future of the Mekong Delta appears balanced on a knife edge, where the success or failure of policies to reverse widespread food and water insecurity from salinisation (Van Tho 2022), land loss through erosion and sediment diversion (Anthony et al. 2015), and multi-source pollution (Renaud et al. 2013) such as thermal variations of water (Ben-Asher et al. 2016) or microplastic pollution (Kieu-Le et al. 2023) will either tip the delta on a pathway towards sustainability or towards collapse.

The GBM delta displayed many characteristics of a collapsed state, primarily associated with social decline (e. g. unemployment, household vulnerability, food insecurity, and mortality) and environmental degradation (principally biodiversity loss, soil quality decline, and salinisation) linked to agricultural collapse (Szabo et al. 2016b; Nicholls et al. 2020). Solutions such as Tidal River Management (Adnan et al. 2020) and mangrove restoration (Banerjee et al. 2023) seek to reinstate natural water–sediment processes, mitigating flood and erosion hazards that are the root causes of the many food production tipping points described in this review.

Efforts to move deltas towards sustainable states are laudable; however, the challenge of doing so may be insurmountable. Increasing costs of energy and material under growing climate instability make sustainable transitions of already degraded delta systems 'very challenging' for the MAW, MRD, and GBM deltas (Day et al. 2016). Most river delta SESs may even be locked into their unsustainable state, heading for collapse unless transformative action can be instigated (Wesselink et al. 2020). Deltas in wealthy nations are expected to fare better, given the economic capacity to maintain existing infrastructure and finance transitions towards more sustainable futures. Even then, increasing climate vulnerability, especially in already flood-prone regions such as the MAW delta, makes this increasingly unlikely (Tessler et al. 2015; Haasnoot

Par31 TVPL (2023) Accessed 27/06/23. https://thuvienphapluat.vn/van-ban/Tai-nguyen-Moi-truong/Decision-450-QD-TTg-2022-Approving-national-environmental-protection-strategy-until-2030-510740.aspx.



The social–ecological system of each of the three river deltas discussed above can conceptually be placed along a continuum between a "utopian" future, where social and ecological processes interact harmoniously, and a "dystopian" future, where environmental collapse due to prolonged unsustainable development makes deltas essentially uninhabitable (Fig. 5). If all the world's river deltas were placed along such a scale (e.g. Renaud et al. 2013), all would likely fall far from a utopian state. Increasing energy and material costs under growing climate instability make sustainable transitions of already degraded delta systems very challenging for the MAW, MRD, and GBM deltas (Day et al. 2016).

Disregarding political factors can lead to a failure to initiate and implement reforms and larger-scale transformations (Seijger et al. 2019; Wesselink et al. 2020) and dual lock-in of technological and institutional systems act as constraints for moving into a more sustainable direction over the longer term (Wesselink et al. 2020). Co-management and integrated river management require consensus amongst political views and power positions of varied actors, which is hard to achieve (Tran et al. 2019; Phong et al. 2023).

RECOMMENDATIONS

Recommendations to aid management decisions related to tipping points identified in this research are presented in Table 1.

To understand and model complex delta SESs, the scientific monitoring of hydrological and ecosystem states, and research on the social dimensions of tipping points, would benefit from financial and technical support from international, national and local institutions (32, 42, 55, 56, 62, 68-69, 84), see also Brondizio et al. (2016). Among other parameters leading to tipping points, additional research on saline water intrusion and soil salinity (18, 39, 48, 52, 67, 74–75), see also Abdullah et al. (2019), Akter et al. (2019), Das et al. (2020), arsenic and heavy metals (36), groundwater depletion (8-12, 13, 74-75, 52) see also Minderhoud et al. (2017) is required. Additional investments in monitoring subsidence by measuring total surface elevation change, e.g. by Interferometric Synthetic Aperture Radar (InSAR), Light Detection and Ranging (LiDAR) or Global Positioning System (GPS), and in situ, subsidence is essential to facilitate management decisions in subsiding deltas (Minderhoud et al. 2017, 2018, 2020).

Based on the result of research and monitoring, a consensus appears in the literature reviewed for greater releases of both fresh water and sediment from dams (4, 23,

 Table 1
 Recommendations proposed in the reviewed papers on how to reduce the effects of negative tipping points and promote positive tipping points

points			
	Recommendations	References by ID number	
Reduce negative tipping points	Monitoring: understand the delta's unique socio-ecological landscape through better monitoring, and modelling of socio-ecological system dynamics—future modelling should consider identifying extremes and/or system-changing thresholds in natural and human environments, with approaches such as horizon scanning. This involves improving the monitoring network to further understand the influence of surface and groundwater on the ecology, understanding vegetation cover (including salt marshes edge), patchiness dynamics through its hydrogeomorphic and biogeochemical implications and ecosystem's interactions with intensifying human-induced stressors.	32: Baigún et al. (2008), 68: Chen et al. (2021), 56: Bush et al. (2010), 42: Cui et al. (2010), 84: Lomeli-Banda et al. (2021), 55: Silliman et al. (2016), and 62: Wright et al. (2018)	
	Releasing freshwater and sediment from upstream: the upstream freshwater supply is necessary for the protection of the mangrove wetland ecosystems in the river deltas. This may involve large scale infrastructure removal or fundamental alteration of basic infrastructures such as dikes and dams or engineering rethinking of infrastructures—which requires investments. Restoring rivers involves the overall understanding of the coastal environment's multiple state dynamics.	24: Garschagen et al. (2011), 4 & 23: Hossain et al. (2017, 2020), 50: Jensen and Morita (2020) 74/75: Kumar et al. (2020), 8-12: Renaud et al. (2013), 13: Hoan et al. (2019), and 52: Sherin et al. (2020)	
	Regulating and controlling groundwater extraction is needed to avoid subsidence, groundwater salinisation and the accumulation of pollution.		
	Regulating land use to avoid smallholders' land loss and enhancing the protection and conservation of ecosystems through policies is needed to reduce industrial forcing on landscapes. Developing effective measures of habitat protection must be planned in regard of communities' livelihoods. Appropriate identification and prioritisation of areas designated for conservation may provide means of reaching the long-term conservation goal only if it considers the social well-being. This includes respecting the existence of a connectivity threshold as well as communities' livelihood to maintain social—ecological systems.	24: Garschagen et al. (2011), and 84: Lomeli-Banda et al. (2021)	
	Learning and knowledge exchange between stakeholders (social learning): improving social learning processes through the concertation of all stakeholders (improved governance). Communities' knowledge should be considered in future planning and design of urban and rural areas. It is important to cultivate bi-directional communication between researchers and stakeholders to help improve the relevance and applicability of the findings. This involves understanding actors'/stakeholders'/residents' perceptions of environmental changes and integrating their ecological knowledge and adaptation measures, into development planning.	87: Nhat Lam Duyen et al. (2021), 4: Hossain et al. (2020), 38: Lam et al. (2018), 51: Long et al. (2020), 29: Shinn (2018), 58: De Lima et al. (2020), 70: Allen (2021), and 71: Lawson et al. (2021)	
		29 & 54: Shinn et al. (2014); Shinn (2018), 77: Kattel (2020), 38: Lam et al. (2018), and 7: Paille et al. (2016)	
	Scale : understanding the interactions between small-scale and large-scale tipping points—understanding hydrological processes are critical to define the functions and values of wetlands, vegetation community evolution since its creation, and the ecological processes happening.	2: de Araujo Barbosa et al. (2016), 24: Garschagen et al. (2011), 27: Deb and Haque (2011), 66: Nijhuis et al. (2021), 70: Allens (2020) and 43: Bargu et al. (2019)	

Table 1 continued

Recommendations

Enhance positive tipping points

Integrated approaches for river and coastal zone management. The integrated approach involves the use of indices to measure the riverine ecosystem health by resource managers as a part of the Integrated Water Resources Management program. Involving interdisciplinary approaches in the management plan can support the long-term conservation and protection of mangrove wetland ecosystems (Islam and Gnauck 2008). This includes the adoption of socio-hydrological concept that gives an equal weight to science (hydrology, meteorology, etc.) and social components (citizen participation, law) to co-design robust solutions for adaption or mitigation measures.

Restore coastal ecosystems and implement green infrastructures (including mangrove and salt marshes restoration). Vegetated wetlands within islands are typically hotspots of land growth and biological nutrient removal, which can counteract land loss and prevent the expansion of coastal oxygen-depleted zones.

Develop climate-smart infrastructures to allow rivers to bring new sediments: e.g. rethink polders and other Tidal River Management.

Climate-smart agriculture: climate resilient aquaculture practices, landscape integrated farming (e.g. Silvo-fisheries), integrated production practices/rice-fish, rotation of crops (rice, shrimp, corn) with mung bean crops, mangrove-shrimp.

Improve the land-use planning, actions, and implementation of well justified river management policies; Expert elicitation with an in-depth polling of experts on issues with high uncertainty or controversy; dynamic planning needs to be associated with monitoring.

Invest in livelihood development through government, equality and poverty reduction, public services, access to basic amenities to reduce social inequality (and all SDGs).

Negotiate multilaterally with the transboundary nations to prevent the ecological collapse of the fish stock is urgently needed. A carefully designed international cooperative governance framework is also thought to protect water resources and sustain ecosystem goods and services.

References by ID number

47: Islam and Gnauck (2008), 28: Liu et al. (2018), 51: Long et al. (2020), 43: Bargu et al. (2019), 68: Chen et al. (2021), 50: Jensen and Morita (2019), 77: Kattel (2020), 74&75: Kumar et al. (2020), and 28: Liu et al. (2018)

26: Day et al. (2019), 68: Chen et al. (2021), 14: Le et al. (2020), 47: Islam and Gnauck (2008), 42: Cui et al. (2010) and 62: Wright et al. (2018)

34: Minar et al. (2013), 26: Day et al. (2019), 53: Allison et al. (2017), 31: Amer et al. (2017), and 72: Rahman et al. (2021)

19 & 20: Marchand et al. (2008), 45: Deinne and Ajayi (2021), 56: Bush et al. (2010), 78: Dou et al. (2020), 46: Dubey et al. (2017), and 82: Freed et al. (2020)

56: Bush et al. (2010), 73: Norgaard et al. (2021)45: Deinne and Ajayi (2021), 78: Dou et al. (2020), and 83: Pham et al. (2017), and 77: Kattel (2020)

24, 50). This recommendation is also supported by a broader research community which was not included in the review (e.g. Syvitski 2008; Syvitski et al. 2009; Tessler et al. 2015, 2018). The fresh water and sediment release is required to be done through concerted basin scale and—where applicable—transboundary efforts between nation states to ensure benefits for communities located downstream. At the same time, effective delta-level policy strategies can support better control and regulation of the extraction of groundwater. This is imperative to limit the extraction for agricultural and industrial purposes leading to delta subsidence, and avoid the salinisation and the pollution of groundwater (8–12, 13, 74–75, 52), see also Minderhoud et al. (2017, 2018, 2020).

Structural changes in natural and social components of deltas, emerging from past land-use changes, have led deltas to become 'locked-in', thus, losing the ability to transform back into 'living' (i.e. dynamic) deltas' and consequently, making them more at risk to shocks (Santos and Dekker 2020). Regulating land use and enhancing the protection and conservation of ecosystems through policies should be done whilst giving full respect and priority to local communities whose livelihoods depend on natural resources and ecosystem services provided by delta forests and wetland systems (5, 25, 32, 36, 50, 57, 62, 68). To avoid negative tipping points and enhance social–ecological resilience, i.e. the ability of a system to persist in the face of perturbations, the literature suggests considering the social context and ecological context together and on the same basis (4, 29, 38, 58, 59, 70, 71, 88–87).

Furthermore, tipping points can be avoided through efficient learning and knowledge exchange between



stakeholders (4, 29, 38, 58, 59, 70, 71, 88–87). Improving social learning processes would benefit from better cooperation, participation, and engagement of all stakeholders (improved governance). Farmers and citizens could be involved in the monitoring with the support of scientists and co-produce sustainable solutions. In Vietnam's Mekong River Delta, some farmers are monitoring the salinity levels in their fields. They respond to saline-induced reductions in rice productivity by practising integrated farming that benefits communities and natural resources management (Leigh et al. 2020; Thanh et al. 2020; Van Kien et al. 2020). Such progress in the field of sustainable management of SESs requires rethinking of the values of the relations between Nature and Society and implementing governance arrangements for better participation and engagement of all stakeholders (Pascual et al. 2023). Through the engagement of all stakeholders, a balance between strengthening ecosystems and safeguarding their services or contributions to communities can be found.

In addition, the implementation of locally led plans can highly benefit from the empowerment of smallholders within local communities to monitor the ecological conditions of the ecosystems (Ranjan 2019). This is possible through the active engagement of all actors within local communities enhanced by participatory co-management practices (7, 29, 38, 54, 77). Community-level information and citizen observation collected with approaches such as citizen science (examples from Moorhouse et al. 2021) or other participatory methods can be meaningfully incorporated into each delta state (Reves-García et al. 2020; Syvitski et al. 2022). Capacity-building can enhance smallholders socio-economic resilience. Ultimately, the engagement of all actors in the definition of the regulation of land use could avoid or limit human impact on the landscapes without dispossessing anyone of the resources needed to sustain livelihoods (Dewan and Nustad 2023). Therefore, the relations of power within local communities, involving inequalities, discriminations and dispossession need to be identified in the phases of concentration for the construction of future landscapes to leave no one behind (de Micheaux et al. 2018; Kumar et al. 2020; Mukherjee and Ghosh 2020). Conservation and restoration cannot be achieved without consideration of social justice (Washington et al. 2018).

To enhance positive tipping points, the literature typically recommends enacting policies that integrate river and coastal zone management (e.g. 47), restoring and deploying green infrastructures (e.g. 26), supporting climate-smart agriculture (20, 45, 46, 56, 78, 82) and agro-ecological practices, improving land-use planning, investing in diversified livelihood development, and improving transboundary negotiations for river management. Integrated river management recognises and includes local ecological

knowledge that supports sustainable practices (Shah and van Koppen 2016; Sebesvari et al. 2017; den Haan et al. 2019; Benson et al. 2020; Ladel et al. 2020; Franzke et al. 2022). Supporting knowledge exchange and learning within communities and between locally rooted stakeholders is now highly recommended in the process leading to deltas' "locally led adaptation" (Rahman et al. 2023a, 2023b).

The literature is overall critical of engineering solutions (such as raising embankments or sea walls) proposed as a sole option to increase SES resilience (50, 58, 59, 70), see also Sarkar et al. (2016), Gain et al. (2019), Ghosh and Mistri (2020), Chaudhuri et al. (2022). To restore coastal ecosystems and implement green infrastructures (including mangrove and salt marsh restoration) and find solutions based on ecosystem or nature-based solutions, the literature recommends improving the monitoring of coastal delta geophysical dynamics from the river basin scale to more local scales (Kumar et al. 2021; Banerjee et al. 2023). Working with people and nature can help in developing sustainable solutions, especially for sediment management (Darby et al. 2015, 2020; Dunn et al. 2019; Best and Darby 2020; Gain et al. 2022). Applied approaches need to be holistically assessed to maximise benefits at the local scale. For example, in Bangladesh, some embankment infrastructures can slow down coastal erosion processes and could help reconstruct marshland, but at the same time, experiments with Tidal River Management (TRM: a form of poldering) appear to be controversial as it results in the temporary loss of productive land and hence livelihoods (Gain et al. 2019). Without addressing the short-term institutional limitations and providing compensation, many communities are reluctant to implement TRM (Gain et al. 2019). The competing interests between hazard exposure, economic development, social welfare, and environmental protection make delta planning more complex, and a clear understanding of trends, threats and trade-offs is essential (Suckall et al. 2018).

Finally, defining alternative sustainable practices to avoid negative tipping points is difficult considering spatial and temporal aspects of delta transformation, especially in large and complex delta systems. Interactions between subsystems and system components in delta SESs are highly complex and dynamic and are, thus, difficult to characterise in management terms. Timescales are important to consider as rapid and short-term economic activity may have a long-term impact on ecosystems. Action can be taken in the short term to avoid a particular tipping point, but long-term time frames are frequently needed to see the benefits of ecosystem restoration. To avoid negative tipping points and to ensure the sustainability of social—ecological systems, it is important to design management and adaptive pathways that balance ecological, social,



economic and governance aspects equally. Recognising early warning signals that indicate when thresholds are being approached is still a major challenge (Scheffer et al. 2009; Dakos et al. 2013). Identifying change drivers as an early warning signal would help in anticipating and allow more time to potentially intervene in the processes leading to negative tipping points.

These recommendations would require intense efforts in the orientations of policies and deciding on trade-offs between economic and ecological dynamics. For example, releasing freshwater or removing dams will reduce water for irrigation during the dry season and hydroelectricity production but will support transport of sediments and water from upstream to downstream (Garschagen et al. 2011; Hossain et al. 2017, 2020; Jensen and Morita 2020). Some recommendations suggest regulating land use and enhancing the protection and conservation of ecosystems through management and policies while others suggest ecosystem restoration, and support for 'smart' agriculture (Yáñez-Arancibia and Day 2004; Chong 2006; Baigún et al. 2008; Darby et al. 2016; Karczmarski et al. 2017; Wright et al. 2018; Bai et al. 2019; Jensen and Morita 2020; Chen et al. 2021). Most of these policies aiming at reducing negative tipping points or enhancing positive ones would be more successful (a) if coupled with an improved social learning process where stakeholders can share and learn from each other's experience of sustainable practices, and (b) if all stakeholders are engaged with and participate in the design and the implementation of policies.

CONCLUSION

Many deltas worldwide have now been or are being transformed from a modified-Holocene state towards a fully Anthropocene state. These transformations, when exacerbated by the effects of climate change, could push some deltas past tipping points toward an unfavourable future. Our cross-system analysis based on an in-depth literature review process has shown that tipping points can occur across different scales of both time and space and within regional or local social-ecological systems. We have identified a wide range of drivers within interlinked social-ecological systems. Recommendations centre around how sustainable agriculture, ecosystem services and nature-based solutions should be considered in the planning of delta infrastructure and integrated into engineering solutions to benefit Anthropocene delta SESs (Brondizio et al. 2016). Multi-stakeholder collaborations from the local to the global level already support the development of advanced governance mechanisms. Capacity-building is also an important tool in identifying and understanding tipping points, especially in large deltas in the context of developing economies (van Nieuwaal et al. 2023). In addition to a fair and adaptive governance system, co-produced scientific collaborations between academic and non-academic stakeholders can help to generate information on the past, present, and potential future social–ecological conditions of the deltas, as a part of an upstream–downstream management system. Additional research on the development of tools, improving the modelling of hazards, sharing data to strengthen the assessment of the vulnerability of social–ecological systems, and providing access to information for stakeholders is urgently required.

Identifying feedback and non-linear responses remains key for developing sustainable solutions to improve delta ecological health and human well-being. Implementing adaptive management on its own might not be sufficient if delta social–ecological tipping points are reached; considering recent indications that the global future of deltas is 'perilous' (Haq and Milliman 2023) efforts must be made in all aspects to avoid negative and irreversible delta tipping points and the loss of sustainable livelihoods in the world's most vulnerable landforms.

Acknowledgements We acknowledge the funding received from the UKRI GCRF Living Deltas Hub under Grant Reference NE/S008926/1 www.livingdeltas.org. This research is the result of a collaboration between Hub researchers from the University of An Giang (Vietnam), the University of Can Tho (Vietnam), the Vietnam National University in Hanoi (Vietnam), Jadavpur University (India), Bangladesh University of Engineering and Technology - BUET (Bangladesh), Dongguk University (South Korea), Newcastle (UK) and the University of Glasgow (UK).

Author contributions Conceptualisation: EC, CL, TB, FGR. Methodology: FGR, TB, TN, CL, EC. Investigation (review of the literature): EC, CL, TB, FGR, TG, SB, LB, TVH, TT, AL, TN, LN, ZS, VKN, IP, SS, SAK, HT. All authors contributed to the review equally. Formal analysis and investigation: EC, CL. Writing—Original draft: EC, CL. Review and Editing: EC, CL, AL, FGR. Visualisation: EC, CL. Funding acquisition: AL, TVH, FGR, ZS, SS. Supervision: FGR.

Funding We acknowledge the funding received from the UKRI GCRF Living Deltas Hub under Grant Reference NE/S008926/1. This research is also funded by Vietnam National University, Ho Chi Minh City (VNU-HCM) under Grant Number TX2024-16-01 (time contribution of staff at Climate Change Institute, An Giang University).

Declarations

Conflict of interest The authors declare no potential conflicts of interest with respect to the research, authorship, and/or publication of this article.

Open Access This article is licensed under a Creative Commons Attribution 4.0 International License, which permits use, sharing, adaptation, distribution and reproduction in any medium or format, as long as you give appropriate credit to the original author(s) and the source, provide a link to the Creative Commons licence, and indicate if changes were made. The images or other third party material in this article are included in the article's Creative Commons licence, unless

indicated otherwise in a credit line to the material. If material is not included in the article's Creative Commons licence and your intended use is not permitted by statutory regulation or exceeds the permitted use, you will need to obtain permission directly from the copyright holder. To view a copy of this licence, visit http://creativecommons.org/licenses/by/4.0/.

REFERENCES

- Abdullah, A.Y.M., R.K. Biswas, A.I. Chowdhury, and S.M. Billah. 2019. Modeling soil salinity using direct and indirect measurement techniques: A comparative analysis. *Environmental Devel*opment 29: 67–80. https://doi.org/10.1016/j.envdev.2018.12.007.
- Adams, H., and S. Kay. 2019. Migration as a human affair: Integrating individual stress thresholds into quantitative models of climate migration. *Environmental Science and Policy* 93: 129– 138. https://doi.org/10.1016/j.envsci.2018.10.015.
- Admiraal, W., E.D. De Ruyter Van, and Steveninck, and H. A. M. De Kruijf. 1989. Environmental stress in five aquatic ecosystems in the floodplain of the River Rhine. *Science of the Total Environment* 78: 59–75. https://doi.org/10.1016/0048-9697(89) 90022-3
- Adnan, M.S.G., R. Talchabhadel, H. Nakagawa, and J.W. Hall. 2020. The potential of Tidal River Management for flood alleviation in South Western Bangladesh. *Science of the Total Environment* 731: 138747. https://doi.org/10.1016/j.scitotenv.2020.138747.
- Akter, R., T.Z. Asik, M. Sakib, M. Akter, M.N. Sakib, A.S.M.A. Al Azad, M. Maruf, A. Haque, et al. 2019. The dominant climate change event for salinity intrusion in the GBM Delta. *Climate* 7: 69. https://doi.org/10.3390/cli7050069.
- Anthony, E.J., G. Brunier, M. Besset, M. Goichot, P. Dussouillez, and V.L. Nguyen. 2015. Linking rapid erosion of the Mekong River Delta to human activities. *Scientific Reports* 5: 1–12. https://doi. org/10.1038/srep14745.
- Armstrong McKay, D.I., A. Staal, J.F. Abrams, R. Winkelmann, B. Sakschewski, S. Loriani, I. Fetzer, S.E. Cornell, et al. 2022. Exceeding 1.5 °C global warming could trigger multiple climate tipping points. *Science*. https://doi.org/10.1126/science.abn7950.
- Bai, J., Q. Zhao, W. Wang, X. Wang, J. Jia, B. Cui, and X. Liu. 2019. Arsenic and heavy metals pollution along a salinity gradient in drained coastal wetland soils: Depth distributions, sources and toxic risks. *Ecological Indicators* 96: 91–98. https://doi.org/ 10.1016/j.ecolind.2018.08.026.
- Baigún, C.R.M., A. Puig, P.G. Minotti, P. Kandus, R. Quintana, R. Vicari, R. Bo, N.O. Oldani, et al. 2008. Resource use in the Parana River Delta (Argentina): Moving away from an ecohydrological approach? *Ecohydrology and Hydrobiology* 8: 245–262. https://doi.org/10.2478/v10104-009-0019-7.
- Banerjee, S., C.J.T. Ladd, A. Chanda, S. Shil, T. Ghosh, A. Large, and T. Balke. 2023. Securing the sustainable future of tropical deltas through mangrove restoration: Lessons from the Indian Sundarban. *One Earth* 6: 190–194. https://doi.org/10.1016/j.oneear.2023.02.015.
- Bargu, S., D. Justic, J.R. White, R. Lane, J. Day, H. Paerl, and R. Raynie. 2019. Mississippi River diversions and phytoplankton dynamics in deltaic Gulf of Mexico estuaries: A review. Estuarine, Coastal and Shelf Science 221: 39–52. https://doi.org/10.1016/j.ecss.2019.02.020.
- Ben-Asher, J., K. Yoshida, and S. Shiozawa. 2016. Thermal variations of water in the Nam Song Stream/Mekong River: I. A mathematical model. Sustainable Water Resources Management 2: 127–134. https://doi.org/10.1007/s40899-016-0044-9.
- Benson, D., A.K. Gain, and C. Giupponi. 2020. Moving beyond water centricity? Conceptualizing integrated water resources management for implementing sustainable development goals.

- Sustainability Science 15: 671–681. https://doi.org/10.1007/s11625-019-00733-5.
- Berchin, I.I., I.B. Valduga, J. Garcia, and J.B.S.O. de Andrade Guerra. 2017. Climate change and forced migrations: An effort towards recognizing climate refugees. *Geoforum* 84: 147–150. https://doi.org/10.1016/j.geoforum.2017.06.022.
- Best, J. 2019. Anthropogenic stresses on the world's big rivers. Nature Geoscience 12: 7–21. https://doi.org/10.1038/s41561-018-0262-x.
- Best, J., and S.E. Darby. 2020. The pace of human-induced change in large rivers: Stresses, resilience, and vulnerability to extreme events. *One Earth*. https://doi.org/10.1016/j.oneear.2020.05.021.
- Biggs, R., G.D. Peterson, and J.C. Rocha. 2018. The regime shifts database: A framework for analyzing regime shifts in social ecological systems. *Ecology and Society*. https://doi.org/10.5751/ ES-10264-230309.
- Brondizio, E.S., N.D. Vogt, A.V. Mansur, E.J. Anthony, S. Costa, and S. Hetrick. 2016. A conceptual framework for analyzing deltas as coupled social–ecological systems: An example from the Amazon River Delta. Sustainability Science 11: 591–609. https:// doi.org/10.1007/s11625-016-0368-2.
- Bush, S.R., P.A.M. van Zwieten, L. Visser, H. van Dijk, R. Bosma, W.F. de Boer, and M. Verdegem. 2010. Scenarios for resilient shrimp aquaculture in tropical coastal areas. *Ecology and Society* 15: art15. https://doi.org/10.5751/ES-03331-150215.
- Chaudhuri, S., V.K. Das, K. Debnath, and S. Hansda. 2022. Embankment breaching at Indian Sundarban—An assessment on altered primary sediment index properties and fluvial flow parameters. ISH Journal of Hydraulic Engineering 28: 449–460. https://doi.org/10.1080/09715010.2021.1913652.
- Chen, Z., H. Xu, and Y. Wang. 2021. Ecological degradation of the Yangtze and Nile Delta-Estuaries in response to dam construction with special reference to monsoonal and arid climate settings. *Water* 13: 1145. https://doi.org/10.3390/w13091145.
- Chong, V.C. 2006. Sustainable utilization and management of mangrove ecosystems of Malaysia. Aquatic Ecosystem Health and Management 9: 249–260. https://doi.org/10.1080/ 14634980600717084.
- Cui, B., Y. Hua, C. Wang, X. Liao, X. Tan, and W. Tao. 2010. Estimation of ecological water requirements based on habitat response to water level in Huanghe River Delta, China. *Chinese Geographical Science* 20: 318–329. https://doi.org/10.1007/s11769-010-0404-6.
- Dakos, V., E.H. van Nes, and M. Scheffer. 2013. Flickering as an early warning signal. *Theoretical Ecology* 6: 309–317. https:// doi.org/10.1007/s12080-013-0186-4.
- Dang, H.D. 2020. Sustainability of the rice-shrimp farming system in Mekong Delta, Vietnam: A climate adaptive model. *Journal of Economics and Development* 22: 21–45. https://doi.org/10.1108/ JED-08-2019-0027.
- Darby, S.E., F.E. Dunn, R.J. Nicholls, M. Rahman, and L. Riddy. 2015. A first look at the influence of anthropogenic climate change on the future delivery of fluvial sediment to the Ganges– Brahmaputra–Meghna delta. *Environmental Science: Processes* and *Impacts* 17: 1587–1600. https://doi.org/10.1039/ C5EM00252D.
- Darby, S.E., C.R. Hackney, J. Leyland, M. Kummu, H. Lauri, D.R. Parsons, J.L. Best, A.P. Nicholas, et al. 2016. Fluvial sediment supply to a mega-delta reduced by shifting tropical-cyclone activity. *Nature* 539: 276–279. https://doi.org/10.1038/nature19809.
- Darby, S.E., K. Appeaning Addo, S. Hazra, Md. M. Rahman, and R.J. Nicholls. 2020. Fluvial sediment supply and relative sea-level rise. In *Deltas in the Anthropocene*, 103–126. Springer. https://doi.org/10.1007/978-3-030-23517-8_5.



- Das, R.S., M. Rahman, N.P. Sufian, S.M.A. Rahman, and M.A.M. Siddique. 2020. Assessment of soil salinity in the accreted and non-accreted land and its implication on the agricultural aspects of the Noakhali coastal region, Bangladesh. *Heliyon*. https://doi.org/10.1016/j.heliyon.2020.e04926.
- Day, J.W., J. Agboola, Z. Chen, C. D'Elia, D.L. Forbes, L. Giosan, P. Kemp, C. Kuenzer, et al. 2016. Approaches to defining deltaic sustainability in the 21st century. *Estuarine, Coastal and Shelf Science* 183: 275–291. https://doi.org/10.1016/j.ecss.2016.06.018.
- Day, J.W., C. Colten, and G.P. Kemp. 2019. Mississippi Delta restoration and protection: Shifting baselines, diminishing resilience, and growing nonsustainability. In *Coasts and estuar*ies, 167–186. Elsevier. https://doi.org/10.1016/B978-0-12-814003-1.00010-1.
- de Araujo Barbosa, C.C., J. Dearing, S. Szabo, S. Hossain, N.T. Binh, D.K. Nhan, and Z. Matthews. 2016. Evolutionary social and biogeophysical changes in the Amazon, Ganges–Brahmaputra– Meghna and Mekong deltas. Sustainability Science 11: 555–574. https://doi.org/10.1007/s11625-016-0371-7.
- De Lima, A.C.B., O. Almeida, M. Pinedo-Vasquez, T.M. Lee, S. Rivero, S. Schramski, and A.V. Mansur. 2020. Climate hazards in small and medium cities in the Amazon Delta and Estuary: Challenges for resilience. *Environment and Urbanization* 32: 195–212. https://doi.org/10.1177/0956247819874586.
- de Micheaux, F.L., J. Mukherjee, and C.A. Kull. 2018. When hydrosociality encounters sediments: Transformed lives and livelihoods in the lower basin of the Ganges River. *Environment* and Planning E: Nature and Space 1: 641–663. https://doi.org/ 10.1177/2514848618813768.
- Dearing, J.A., R. Wang, K. Zhang, J.G. Dyke, H. Haberl, M.S. Hossain, P.G. Langdon, T.M. Lenton, et al. 2014. Safe and just operating spaces for regional social–ecological systems. *Global Environmental Change* 28: 227–238. https://doi.org/10.1016/j.gloenvcha.2014.06.012.
- Dearing, J., B. Acma, S. Bub, F. Chambers, X. Chen, J. Cooper, D. Crook, X. Dong, et al. 2015. Social–ecological systems in the Anthropocene: The need for integrating social and biophysical records at regional scales. *The Anthropocene Review* 2: 220–246. https://doi.org/10.1177/2053019615579128.
- Deb, A.K., and C.E. Haque. 2011. 'Sufferings Start from the Mothers' Womb': Vulnerabilities and livelihood war of the small-scale fishers of Bangladesh. *Sustainability* 3: 2500–2527. https://doi.org/10.3390/su3122500.
- den Haan, R.J., J.M. Fliervoet, M.C. van der Voort, V.J. Cortes Arevalo, and S.J.M.H. Hulscher. 2019. Understanding actor perspectives regarding challenges for integrated river basin management. *International Journal of River Basin Management* 17: 229–242. https://doi.org/10.1080/15715124.2018.1503186.
- Deinne, C.E., and D.D. Ajayi. 2021. Dynamics of inequality, poverty and sustainable development of Delta State, Nigeria. *GeoJournal* 86: 431–443. https://doi.org/10.1007/s10708-019-10068-4.
- Dewan, C., and K.G. Nustad. 2023. 'Fluid Dispossessions': Contested waters in capitalist natures. *Ethnos*. https://doi.org/10.1080/00141844.2023.2214340.
- Dou, Y., P.J. Deadman, M. Berbés-Blázquez, N.D. Vogt, and O. Almeida. 2020. Pathways out of poverty through the lens of development resilience: An agent-based simulation. *Ecology and Society* 25: art3. https://doi.org/10.5751/ES-11842-250403.
- Dubey, S.K., R.K. Trivedi, B.K. Chand, B. Mandal, and S.K. Rout. 2017. Farmers' perceptions of climate change, impacts on freshwater aquaculture and adaptation strategies in climatic change hotspots: A case of the Indian Sundarban delta. *Environmental Development* 21: 38–51. https://doi.org/10.1016/ j.envdev.2016.12.002.

- Dunn, F.E., S.E. Darby, R.J. Nicholls, S. Cohen, C. Zarfl, and B.M. Fekete. 2019. Projections of declining fluvial sediment delivery to major deltas worldwide in response to climate change and Anthropogenic stress. *Environmental Research Letters*. https://doi.org/10.1088/1748-9326/ab304e.
- Eberle, C., J. O'Connor, L. Narvaez, M. Mena Benavides, and Z. Sebesvari. 2023. *Interconnected disaster risks 2023: Risk tipping points*. Bonn: OCHA. https://doi.org/10.53324/WTWN2495.
- Edmonds, D.A., R.L. Caldwell, E.S. Brondizio, and S.M.O. Siani. 2020. Coastal flooding will disproportionately impact people on river deltas. *Nature Communications* 11: 1–8. https://doi.org/ 10.1038/s41467-020-18531-4.
- Franzke, C.L.E., A. Ciullo, E.A. Gilmore, D.M. Matias, N. Nagabhatla, A. Orlov, S.K. Paterson, J. Scheffran, et al. 2022. Perspectives on tipping points in integrated models of the natural and human Earth system: Cascading effects and telecoupling. *Environmental Research Letters* 17: 015004. https://doi.org/10.1088/1748-9326/ac42fd.
- Gain, A.K., M. Ashik-Ur-Rahman, and D. Benson. 2019. Exploring institutional structures for Tidal River Management in the Ganges-Brahmaputra Delta in Bangladesh. *Die Erde* 150: 184– 195. https://doi.org/10.12854/erde-2019-434.
- Gain, A.K., M.M. Rahman, M.S. Sadik, M.S.G. Adnan, S. Ahmad, S. M.M. Ahsan, M. Ashik-Ur-Rahman, T. Balke, et al. 2022. Overcoming challenges for implementing nature-based solutions in deltaic environments: Insights from the Ganges-Brahmaputra Delta in Bangladesh. *Environmental Research Letters* 17: 064052. https://doi.org/10.1088/1748-9326/ac740a.
- Garschagen, M. 2010. Crises prevention and climate change adaptation in the coupled social ecological systems of the Mekong Delta, Vietnam: The need for rethinking concepts and policies. In *Tipping points in humanitarian crisis: From hot spots to hot systems*, ed. X. Shen, T.E. Downing, and H. Mohamed, Vol. 13, 45–55. University, Institute for Environment and Human Security (UNU-EHS). https://collections.unu.edu/eserv/UNU:1880/pdf7511.pdf.
- Garschagen, M., F.G. Renaud, and J. Birkmann. 2011. Dynamic resilience of peri-urban agriculturalists in the Mekong Delta under pressures of socio-economic transformation and climate change. In *Advances in global change research*, Vol. 45, 141– 163. Springer. https://doi.org/10.1007/978-94-007-0934-8_9.
- Ghosh, S., and B. Mistri. 2020. Geo-historical appraisal of embankment breaching and its management on active tidal land of Sundarban: A case study in Gosaba Island, South 24 Parganas, West Bengal. Space and Culture, India. https://doi.org/10.20896/ SACI.V7I4.587.
- Haasnoot, M., S. Brown, P. Scussolini, J.A. Jimenez, A.T. Vafeidis, and R.J. Nicholls. 2019. Generic adaptation pathways for coastal archetypes under uncertain sea-level rise. *Environmental Research Communications* 1: 071006. https://doi.org/10.1088/2515-7620/ab1871.
- Haq, B., and J. Milliman. 2023. Perilous future for river deltas. *GSA Today* 33: 4–12. https://doi.org/10.1130/GSATG566A.1.
- Hill, C., F. Dunn, A. Haque, F. Amoako-Johnson, R.J. Nicholls, P.V. Raju, and K. Appeaning Addo. 2020. Hotspots of present and future risk within deltas: Hazards, exposure and vulnerability. In *Deltas in the Anthropocene*, 127–151. Springer. https://doi.org/10.1007/978-3-030-23517-8_6.
- Hillebrand, H., I. Donohue, W.S. Harpole, D. Hodapp, M. Kucera, A. M. Lewandowska, J. Merder, J.M. Montoya, et al. 2020. Thresholds for ecological responses to global change do not emerge from empirical data. *Nature Ecology and Evolution* 4: 1502–1509. https://doi.org/10.1038/s41559-020-1256-9.
- Hoan, N.X., D. Nguyen Khoi, and L.D. Trung. 2019. Assessing the adaptive capacity of farmers under the impact of saltwater intrusion in the Vietnamese Mekong Delta. *Journal of*



- Environmental Planning and Management 62: 1619–1635. https://doi.org/10.1080/09640568.2019.1631147.
- Hoitink, A.J.F., J.A. Nittrouer, P. Passalacqua, J.B. Shaw, E.J. Langendoen, Y. Huismans, and D.S. van Maren. 2020. Resilience of river deltas in the Anthropocene. *Journal of Geophysical Research: Earth Surface*. https://doi.org/10.1029/2019JF005201.
- Holling, C.S. 1973. Resilience and stability of ecological systems. Annual Review of Ecological Systems 4: 1–23.
- Hossain, M.S., J.A. Dearing, F. Eigenbrod, and F.A. Johnson. 2017. Operationalizing safe operating space for regional social– ecological systems. *Science of the Total Environment* 584–585: 673–682. https://doi.org/10.1016/j.scitotenv.2017.01.095.
- Hossain, M.S., J. Ramirez, S. Szabo, F. Eigenbrod, F.A. Johnson, C.I. Speranza, and J.A. Dearing. 2020. Participatory modelling for conceptualizing social–ecological system dynamics in the Bangladesh delta. *Regional Environmental Change*. https://doi. org/10.1007/s10113-020-01599-5.
- Hughes, T.P., S. Carpenter, J. Rockström, M. Scheffer, and B. Walker. 2013. Multiscale regime shifts and planetary boundaries. *Trends in Ecology and Evolution*. https://doi.org/10.1016/j.tree.2013.05.019.
- Ibáñez, C., J.W. Day, and E. Reyes. 2014. The response of deltas to sea-level rise: Natural mechanisms and management options to adapt to high-end scenarios. *Ecological Engineering* 65: 122– 130. https://doi.org/10.1016/j.ecoleng.2013.08.002.
- Jensen, C.B., and A. Morita. 2020. Deltas in crisis: From systems to sophisticated conjunctions. *Sustainability (switzerland)*. https:// doi.org/10.3390/su12041322.
- Karczmarski, L., S.L. Huang, and S.C.Y. Chan. 2017. Threshold of long-term survival of a coastal delphinid in Anthropogenically degraded environment: Indo-Pacific humpback dolphins in Pearl River Delta. Scientific Reports 7: 1–10. https://doi.org/10.1038/ srep42900.
- Kattel, G.R. 2020. Are freshwater systems in Lower Mekong Basin (Southeast Asia) resilient? A synthesis of social–ecological system. *Environmental Research Communications*. https://doi. org/10.1088/2515-7620/abcca9.
- Kemp, L., C. Xu, J. Depledge, K.L. Ebi, G. Gibbins, T.A. Kohler, J. Rockström, M. Scheffer, et al. 2022. Climate Endgame: Exploring catastrophic climate change scenarios. *Proceedings of the National Academy of Sciences of USA*. https://doi.org/10.1073/pnas.2108146119.
- Kieu-Le, T.-C., Q.-T. Thuong, T.-N.-S. Truong, T.-M.-T. Le, Q.-V. Tran, and E. Strady. 2023. Baseline concentration of microplastics in surface water and sediment of the northern branches of the Mekong River Delta, Vietnam. *Marine Pollution Bulletin* 187: 114605. https://doi.org/10.1016/j.marpolbul.2023.114605.
- Kruse, J., M. Koch, C.M. Khoi, G. Braun, Z. Sebesvari, and W. Amelung. 2020. Land use change from permanent rice to alternating rice-shrimp or permanent shrimp in the coastal Mekong Delta, Vietnam: Changes in the nutrient status and binding forms. Science of the Total Environment 703: 134758. https://doi.org/10.1016/j.scitotenv.2019.134758.
- Kuenzer, C., and F.G. Renaud. 2012. Climate and environmental change in river deltas globally: Expected impacts, resilience, and adaptation. https://doi.org/10.1007/978-94-007-3962-8_2.
- Kuenzer, C., V. Heimhuber, J. Day, O. Varis, T. Bucx, F. Renaud, L. Gaohuan, V.Q. Tuan, et al. 2020. Profiling resilience and adaptation in mega deltas: A comparative assessment of the Mekong, Yellow, Yangtze, and Rhine Deltas. *Ocean and Coastal Management* 198: 105362. https://doi.org/10.1016/j.ocecoaman.2020.105362.
- Kumar, P., R. Avtar, R. Dasgupta, B.A. Johnson, A. Mukherjee, M.N. Ahsan, D.C.H. Nguyen, H.Q. Nguyen, et al. 2020. Sociohydrology: A key approach for adaptation to water scarcity and achieving human well-being in large riverine islands. *Progress in*

- Disaster Science 8: 100134. https://doi.org/10.1016/j.pdisas.2020.100134.
- Kumar, P., S.E. Debele, J. Sahani, N. Rawat, B. Marti-Cardona, S.M. Alfieri, B. Basu, A.S. Basu, et al. 2021. An overview of monitoring methods for assessing the performance of nature-based solutions against natural hazards. *Earth-Science Reviews* 217: 103603. https://doi.org/10.1016/j.earscirev.2021.103603.
- Ladel, J., M. Mehta, G. Gulemvuga, and L. Namayanga. 2020. Water Policy on SDG6.5 implementation: Progress in integrated and transboundary water resources management implementation. In World water policy, 6. https://doi.org/10.1002/wwp2.12025.
- Lam, N.S.N., Y.J. Xu, K.B. Liu, D.E. Dismukes, M. Reams, R.K. Pace, Y. Qiang, S. Narra, et al. 2018. Understanding the Mississippi River delta as a coupled natural-human system: Research methods, challenges, and prospects. *Water (Switzerland)* 10: 1054. https://doi.org/10.3390/w10081054.
- Lauerburg, R.A.M., R. Diekmann, B. Blanz, K. Gee, H. Held, A. Kannen, C. Möllmann, W.N. Probst, et al. 2020. Socio-ecological vulnerability to tipping points: A review of empirical approaches and their use for marine management. Science of the Total Environment. https://doi.org/10.1016/j.scitotenv.2019.135838.
- Le, H.A., N. Gratiot, W. Santini, O. Ribolzi, D. Tran, X. Meriaux, E. Deleersnijder, and S. Soares-Frazão. 2020. Suspended sediment properties in the Lower Mekong River, from fluvial to estuarine environments. *Estuarine, Coastal and Shelf Science* 233: 106522. https://doi.org/10.1016/j.ecss.2019.106522.
- Lebel, L., N.H. Tri, A. Saengnoree, S. Pasong, U. Buatama, and L.K. Thoa. 2002. Industrial transformation and shrimp aquaculture in Thailand and Vietnam: Pathways to ecological, social, and economic sustainability? *Ambio* 31: 311–323. https://doi.org/10.1579/0044-7447-31.4.311.
- Leigh, C., B. Stewart-Koster, N. Van Sang, L. Van Truc, L.H. Hiep, V.B. Xoan, N.T.N. Tinh, L.T. An, et al. 2020. Rice-shrimp ecosystems in the Mekong Delta: Linking water quality, shrimp and their natural food sources. *Science of the Total Environment*. https://doi.org/10.1016/j.scitotenv.2020.139931.
- Lenard, S.J.P., J. Lavé, C. France-Lanord, G. Aumaître, D.L. Bourlès, and K. Keddadouche. 2020. Steady erosion rates in the Himalayas through Late Cenozoic climatic changes. *Nature Geoscience* 13: 448–452. https://doi.org/10.1038/s41561-020-0585-2.
- Lenton, T.M. 2011. Early warning of climate tipping points. *Nature Climate Change*. https://doi.org/10.1038/nclimate1143.
- Lenton, T.M. 2020. Tipping positive change. Philosophical Transactions of the Royal Society B: Biological Sciences 375: 1–2. https://doi.org/10.1098/rstb.2019.0123.
- Lenton, T.M., H. Held, E. Kriegler, J.W. Hall, W. Lucht, S. Rahmstorf, and H.J. Schellnhuber. 2008. Tipping elements in the Earth's climate system. *Proceedings of the National Academy of Sciences of USA* 105: 1786–1793. https://doi.org/10.1073/pnas.0705414105.
- Lincke, D., and J. Hinkel. 2021. Coastal migration due to 21st century sea-level rise. *Earth's Future*. https://doi.org/10.1029/2020EF001965.
- Liu, J., H. Mooney, V. Hull, S.J. Davis, J. Gaskell, T. Hertel, J. Lubchenco, K.C. Seto, et al. 2015. Systems integration for global sustainability. *Science*. https://doi.org/10.1126/science.1258832.
- Liu, B., S. Peng, Y. Liao, and W. Long. 2018. The causes and impacts of water resources crises in the Pearl River Delta. *Journal of Cleaner Production* 177: 413–425. https://doi.org/10.1016/j. jclepro.2017.12.203.
- Lomeli-Banda, M.A., J. Ramírez-Hernández, J.E. Rodríguez-Burgueño, and C. Salazar-Briones. 2021. The role of hydrological processes in ecosystem conservation: Comprehensive water management for a wetland in an arid climate. *Hydrological Processes* 25: e14013. https://doi.org/10.1002/hyp.14013.



- Long, V.N., Y. Cheng, and T.D.N. Le. 2020. Flood-resilient urban design based on the indigenous landscape in the city of Can Tho, Vietnam. *Urban Ecosystems* 23: 675–687. https://doi.org/ 10.1007/s11252-020-00941-3.
- Loucks, D.P. 2019. Developed river deltas: Are they sustainable? Environmental Research Letters 14: 113004. https://doi.org/10.1088/1748-9326/ab4165.
- Magnan, A.K., M. Oppenheimer, M. Garschagen, M.K. Buchanan, V. K.E. Duvat, D.L. Forbes, J.D. Ford, E. Lambert, et al. 2022. Sea level rise risks and societal adaptation benefits in low-lying coastal areas. *Scientific Reports* 12: 10677. https://doi.org/10.1038/s41598-022-14303-w.
- McCracken, M., and A.T. Wolf. 2019. Updating the Register of International River Basins of the world. *International Journal of Water Resources Development* 35: 732–782. https://doi.org/10.1080/07900627.2019.1572497.
- McLeman, R. 2018. Thresholds in climate migration. *Population and Environment*. https://doi.org/10.1007/s11111-017-0290-2.
- McNeill, L.C., B. Dugan, J. Backman, K.T. Pickering, H.F.A. Pouderoux, T.J. Henstock, K.E. Petronotis, A. Carter, et al. 2017. Understanding Himalayan erosion and the significance of the Nicobar Fan. *Earth and Planetary Science Letters* 475: 134–142. https://doi.org/10.1016/j.epsl.2017.07.019.
- Milkoreit, M., J. Hodbod, J. Baggio, K. Benessaiah, R. Calderón-Contreras, J.F. Donges, J.D. Mathias, J.C. Rocha, et al. 2018. Defining tipping points for social–ecological systems scholarship—An interdisciplinary literature review. *Environmental Research Letters*. https://doi.org/10.1088/1748-9326/aaaa75.
- Minar, M.H., M.B. Hossain, and M.D. Shamsuddin. 2013. Climate change and coastal zone of Bangladesh: Vulnerability, resilience and adaptability. *Middle East Journal of Scientific Research* 13: 114–120. https://doi.org/10.5829/idosi.mejsr.2013.13.1.64121.
- Minderhoud, P.S.J., G. Erkens, V.H. Pham, V.T. Bui, L. Erban, H. Kooi, and E. Stouthamer. 2017. Impacts of 25 years of groundwater extraction on subsidence in the Mekong Delta, Vietnam. *Environmental Research Letters* 12: 064006. https://doi.org/10.1088/1748-9326/aa7146.
- Minderhoud, P.S.J., L. Coumou, L.E. Erban, H. Middelkoop, E. Stouthamer, and E.A. Addink. 2018. The relation between land use and subsidence in the Vietnamese Mekong Delta. Science of the Total Environment 634: 715–726. https://doi.org/10.1016/j.scitotenv.2018.03.372.
- Minderhoud, P.S.J., H. Middelkoop, G. Erkens, and E. Stouthamer. 2020. Groundwater extraction may drown mega-delta: Projections of extraction-induced subsidence and elevation of the Mekong Delta for the 21st century. *Environmental Research* Communications 2: 011005. https://doi.org/10.1088/2515-7620/ ab5e21.
- Moder, F., C. Kuenzer, Z. Xu, P. Leinenkugel, B. Van Quyen, F.G. Renaud, and C. Kuenzer. 2012. The Mekong Delta system. In *The Mekong Delta system*, 133–165. https://doi.org/10.1007/978-94-007-3962-8.
- Moher, D., L. Shamseer, M. Clarke, D. Ghersi, A. Liberati, M. Petticrew, P. Shekelle, L.A. Stewart, et al. 2016. Preferred reporting items for systematic review and meta-analysis protocols (PRISMA-P) 2015 statement. Revista Espanola De Nutricion Humana y Dietetica. https://doi.org/10.1186/2046-4053-4-1.
- Moore, M.L., O. Tjornbo, E. Enfors, C. Knapp, J. Hodbod, J.A. Baggio, A. Norström, P. Olsson, et al. 2014. Studying the complexity of change: Toward an analytical framework for understanding deliberate social–ecological transformations. *Ecology and Society*. https://doi.org/10.5751/ES-06966-190454.
- Moorhouse, H.L., L.R. Roberts, S. McGowan, V.N. Panizzo, P. Barker, M. Salehin, T.N. Do, P. Nguyen Thanh, et al. 2021. Tropical Asian mega-delta ponds: Important and threatened

- socio-ecological systems. *Geo: Geography and Environment*. https://doi.org/10.1002/geo2.103.
- Mukherjee, J., and P. Ghosh. 2020. Fluid epistemologies. Ecology, Economy and Society: the INSEE Journal. https://doi.org/ 10.37773/ees.y3i2.222.
- Nguyen, M.T., F.G. Renaud, and Z. Sebesvari. 2019a. Drivers of change and adaptation pathways of agricultural systems facing increased salinity intrusion in coastal areas of the Mekong and Red River deltas in Vietnam. *Environmental Science & Policy* 92: 331–348. https://doi.org/10.1016/j.envsci.2018.10.016.
- Nguyen, M.T., F.G. Renaud, Z. Sebesvari, and D.C. Nguyen. 2019b. Resilience of agricultural systems facing increased salinity intrusion in deltaic coastal areas of Vietnam. *Ecology and Society* 24: art19. https://doi.org/10.5751/ES-11186-240419.
- Nhat Lam Duyen, T., R.F. Rañola, B.O. Sander, R. Wassmann, N.D. Tien, and N.N.K. Ngoc. 2021. A comparative analysis of gender and youth issues in rice production in North, Central, and South Vietnam. Climate and Development 13: 115–127. https://doi.org/10.1080/17565529.2020.1734771.
- Nicholls, R.J., N. Adger, C.W. Hutton, and S.E. Hanson. 2020. *Deltas in the Anthropocene*. https://doi.org/10.1007/978-3-030-23517-8
- Nienhuis, J.H., A.D. Ashton, D.A. Edmonds, A.J.F. Hoitink, A.J. Kettner, J.C. Rowland, and T.E. Törnqvist. 2020. Global-scale human impact on delta morphology has led to net land area gain. Nature 577: 514–518. https://doi.org/10.1038/s41586-019-1905-0
- van Nieuwaal, K., V. Langenberg, and P. Odhengo. 2023. Knowledge exchange and capacity building in deltas: Experiences of the Delta Alliance. *Aquatic Ecosystem Health and Management* 26: 80–86. https://doi.org/10.14321/aehm.026.02.080.
- Nijhuis, S., L. Xiong, and D. Cannatella. 2021. Towards a landscapebased regional design approach for adaptive transformation in urbanizing deltas. *Research in Urbanism Series* 6: 55–80. https:// doi.org/10.7480/rius.6.94.
- Norgaard, R.B., J.A. Wiens, S.B. Brandt, E.A. Canuel, T.K. Collier, V.H. Dale, H.J.S. Fernando, T.L. Holzer, et al. 2021. Preparing scientists, policy-makers, and managers for a fast-forward future. San Francisco Estuary and Watershed Science 19: 1–22. https:// doi.org/10.15447/SFEWS.2021V19ISS2ART2.
- Nuttall, M. 2012. Tipping points and the human world: Living with change and thinking about the future. *Ambio* 41: 96–105. https://doi.org/10.1007/s13280-011-0228-3.
- O'Connor, J., C. Eberle, Z. Sebesvari, D. Cotti, M. Hagenlocher, J. Hassel, S. Janzen, L. Narvaez, et al. 2021. *Interconnected disaster risks—UNU-EHS (2021)*. Bonn: UNU-EHS.
- Pascual, U., P. Balvanera, C.B. Anderson, R. Chaplin-Kramer, M. Christie, D. González-Jiménez, A. Martin, C.M. Raymond, et al. 2023. Diverse values of nature for sustainability. *Nature* 620: 813–823. https://doi.org/10.1038/s41586-023-06406-9.
- Pham, V.H.T., R. Febriamansyah, A. Afrizal, and T.A. Tran. 2018. Government intervention and farmers' adaptation to saline intrusion: A case study in the Vietnamese Mekong Delta. *International Journal on Advanced Science, Engineering and Information Technology* 8: 2142. https://doi.org/10.18517/ijaseit.8.5.7090.
- Phong, N.T., C.T. Nuong, and N.H. Quang. 2023. Local perceptions of mangrove protection and livelihood improvement in comanagement: Lessons learnt and recommendations. *Ocean and Coastal Management* 237: 106530. https://doi.org/10.1016/j. ocecoaman.2023.106530.
- Rahman, M.K., T.W. Crawford, B.K. Paul, M. Sariful Islam, S. Curtis, M. Giashuddin Miah, and M. Rafiqul Islam. 2021. Riverbank erosions, coping strategies, and resilience thinking of the Lower-Meghna River Basin community, Bangladesh. In Climate change management, 259–278. Springer. https://doi.org/10.1007/978-3-030-77259-8_13.

- Rahman, M.F., C.J.T. Ladd, A. Large, S. Banerjee, A.G. Vovides, A. C.G. Henderson, F.G. Renaud, T. Balke, et al. 2023a. Locally led adaptation is key to ending deforestation. *One Earth* 6: 81–85. https://doi.org/10.1016/j.oneear.2023.01.011.
- Rahman, M.F., D. Falzon, S. Robinson, L. Kuhl, R. Westoby, J. Omukuti, E.L.F. Schipper, K.E. McNamara, et al. 2023b. Locally led adaptation: Promise, pitfalls, and possibilities. Ambio. 52: 1543–1557. https://doi.org/10.1007/s13280-023-01884-7.
- Ranjan, R. 2019. Optimal mangrove restoration through community engagement on coastal lands facing climatic risks: The case of Sundarbans region in India. *Land Use Policy* 81: 736–749. https://doi.org/10.1016/j.landusepol.2018.11.047.
- Renaud, F.G., J.P. Syvitski, Z. Sebesvari, S.E. Werners, H. Kremer, C. Kuenzer, R. Ramesh, A. Jeuken, et al. 2013. Tipping from the Holocene to the Anthropocene: How threatened are major world deltas? *Current Opinion in Environmental Sustainability* 5: 644– 654. https://doi.org/10.1016/j.cosust.2013.11.007.
- Renaud, F.G., T.T.H. Le, C. Lindener, V.T. Guong, and Z. Sebesvari. 2015. Resilience and shifts in agro-ecosystems facing increasing sea-level rise and salinity intrusion in Ben Tre Province, Mekong Delta. Climatic Change 133: 69–84. https://doi.org/10.1007/ s10584-014-1113-4.
- Reyers, B., C. Folke, M.-L. Moore, R. Biggs, and V. Galaz. 2018. Social–ecological systems insights for navigating the dynamics of the Anthropocene. *Annual Review of Environment and Resources* 43: 267–289. https://doi.org/10.1146/annurev-environ-110615-085349.
- Reyes-García, V., Á. Fernández-Llamazares, D. García-del-Amo, and M. Cabeza. 2020. Operationalizing local ecological knowledge in climate change research: Challenges and opportunities of citizen science. https://doi.org/10.1007/978-3-030-37312-2_9
- Rocha, J.C., G.D. Peterson, and R. Biggs. 2015. Regime shifts in the Anthropocene: Drivers, risks, and resilience. *PLoS ONE*. https://doi.org/10.1371/journal.pone.0134639.
- Rocha, J.C., G. Peterson, Ö. Bodin, and S. Levin. 2018. Cascading regime shifts within and across scales. *Science*. https://doi.org/ 10.1126/science.aat7850.
- Rockström, J., W. Steffen, K. Noone, Å. Persson, F.S. Chapin, E.F. Lambin, T.M. Lenton, M. Scheffer, et al. 2009. A safe operating space for humanity. *Nature* 461: 472–475. https://doi.org/10.1038/461472a.
- Santos, M.J., and S.C. Dekker. 2020. Locked-in and living delta pathways in the Anthropocene. *Scientific Reports* 10: 19598. https://doi.org/10.1038/s41598-020-76304-x.
- Sarkar, H., A. Roy, and G. Siddique. 2016. Impact of embankment breaching on rural livelihood: A case of Ghoramara Island of the Sundarbans Delta in South 24 Parganas District, West Bengal V, 97–117.
- Scheffer, M., and S.R. Carpenter. 2003. Catastrophic regime shifts in ecosystems: Linking theory to observation. *Trends in Ecology* and Evolution. https://doi.org/10.1016/j.tree.2003.09.002.
- Scheffer, M., J. Bascompte, W.A. Brock, V. Brovkin, S.R. Carpenter, V. Dakos, H. Held, E.H. Van Nes, et al. 2009. Early-warning signals for critical transitions. *Nature* 461: 53–59. https://doi.org/ 10.1038/nature08227.
- Scown, M.W., F.E. Dunn, S.C. Dekker, D.P. van Vuuren, S. Karabil, E.H. Sutanudjaja, M.J. Santos, P.S.J. Minderhoud, et al. 2023. Global change scenarios in coastal river deltas and their sustainable development implications. *Global Environmental Change* 82: 102736. https://doi.org/10.1016/j. gloenvcha.2023.102736.
- Sebesvari, Z., S. Rodrigues, and F. Renaud. 2017. Mainstreaming ecosystem-based climate change adaptation into integrated water resources management in the Mekong region. *Regional Envi*ronmental Change. https://doi.org/10.1007/s10113-017-1161-1.

- Seijger, C., V.T.M. Hoang, G. van Halsema, W. Douven, and A. Wyatt. 2019. Do strategic delta plans get implemented? The case of the Mekong Delta Plan. *Regional Environmental Change* 19: 1131–1145. https://doi.org/10.1007/s10113-019-01464-0.
- Shah, T., and B. van Koppen. 2016. The precept and practice of Integrated Water Resources Management (IWRM) in India. In Global issues in water policy, Vol. 16. https://doi.org/10.1007/ 978-3-319-25184-4_2.
- Shinn, J.E. 2018. Toward anticipatory adaptation: Transforming social-ecological vulnerabilities in the Okavango Delta, Botswana. *Geographical Journal* 184: 179–191. https://doi.org/ 10.1111/geoi.12244.
- Shinn, J.E., B. King, K.R. Young, and K.A. Crews. 2014. Variable adaptations: Micro-politics of environmental displacement in the Okavango Delta, Botswana. *Geoforum* 57: 21–29. https://doi. org/10.1016/j.geoforum.2014.08.006.
- Silliman, B.R., P.M. Dixon, C. Wobus, Q. He, P. Daleo, B.B. Hughes, M. Rissing, J.M. Willis, et al. 2016. Thresholds in marsh resilience to the Deepwater Horizon oil spill. *Scientific Reports*. https://doi.org/10.1038/srep32520.
- Steffen, W., K. Richardson, J. Rockström, S.E. Cornell, I. Fetzer, E. M. Bennett, R. Biggs, S.R. Carpenter, et al. 2015a. Planetary boundaries: Guiding human development on a changing planet. Science. https://doi.org/10.1126/science.1259855.
- Steffen, W., W. Broadgate, L. Deutsch, O. Gaffney, and C. Ludwig. 2015b. The trajectory of the Anthropocene: The great acceleration. *Anthropocene Review* 2: 81–98. https://doi.org/10.1177/ 2053019614564785.
- Suckall, N., E.L. Tompkins, R.J. Nicholls, A.S. Kebede, A.N. Lázár, C. Hutton, K. Vincent, A. Allan, et al. 2018. A framework for identifying and selecting long term adaptation policy directions for deltas. Science of the Total Environment 633: 946–957. https://doi.org/10.1016/j.scitotenv.2018.03.234.
- Suding, K.N., K.L. Gross, and G.R. Houseman. 2004. Alternative states and positive feedbacks in restoration ecology. *Trends in Ecology and Evolution*. https://doi.org/10.1016/j. tree.2003.10.005.
- Syvitski, J.P.M. 2008. Deltas at risk. *Sustainability Science* 3: 23–32. https://doi.org/10.1007/s11625-008-0043-3.
- Syvitski, J.P.M., A.J. Kettner, I. Overeem, E.W.H. Hutton, M.T. Hannon, G.R. Brakenridge, J.W. Day, C. Vörösmarty, et al. 2009. Sinking deltas. *Nature Geoscience* 2: 681–686.
- Syvitski, J., E. Anthony, Y. Saito, F. Zăinescu, J. Day, J.P. Bhattacharya, and L. Giosan. 2022. Large deltas, small deltas: Toward a more rigorous understanding of coastal marine deltas. Global and Planetary Change 218: 103958. https://doi.org/10.1016/j.gloplacha.2022.103958.
- Szabo, S., R.J. Nicholls, B. Neumann, F.G. Renaud, Z. Matthews, Z. Sebesvari, A. AghaKouchak, R. Bales, et al. 2016a. Making SDGs work for climate change hotspots. *Environment* 58: 24–33. https://doi.org/10.1080/00139157.2016.1209016.
- Szabo, S., M.S. Hossain, W.N. Adger, Z. Matthews, S. Ahmed, A.N. Lázár, and S. Ahmad. 2016b. Soil salinity, household wealth and food insecurity in tropical deltas: Evidence from south-west coast of Bangladesh. Sustainability Science 11: 411–421. https://doi.org/10.1007/s11625-015-0337-1.
- Tàbara, J.D., J. Lieu, R. Zaman, C. Ismail, and T. Takama. 2022. On the discovery and enactment of positive socio-ecological tipping points: Insights from energy systems interventions in Bangladesh and Indonesia. *Sustainability Science*. https://doi.org/10.1007/ s11625-021-01050-6.
- Tessler, Z.D., C.J. Vörösmarty, M. Grossberg, I. Gladkova, H. Aizenman, J.P.M. Syvitski, and E. Foufoula-Georgiou. 2015. Profiling risk and sustainability in coastal deltas of the world. Science 349: 638–643. https://doi.org/10.1126/science.aab3574.



- Tessler, Z.D., C.J. Vörösmarty, I. Overeem, and J.P.M. Syvitski. 2018. A model of water and sediment balance as determinants of relative sea level rise in contemporary and future deltas. *Geomorphology* 305: 209–220. https://doi.org/10.1016/j. geomorph.2017.09.040.
- Thanh, T.N., V.P.D. Tri, S. Kim, T.N. Phuong, T.L. Mong, and P.V. Tuan. 2020. A subregional model of system dynamics research on surface water resource assessment for paddy rice production under climate change in the Vietnamese Mekong Delta. *Climate* 8: 1–21. https://doi.org/10.3390/cli8030041.
- Törnqvist, T.E., K.L. Jankowski, Y.-X. Li, and J.L. González. 2020.
 Tipping points of Mississippi Delta marshes due to accelerated sea-level rise. *Science Advances*. https://doi.org/10.1126/sciadv.aaz5512
- Tran, T.A., J. Pittock, and L.A. Tuan. 2019. Adaptive co-management in the Vietnamese Mekong Delta: Examining the interface between flood management and adaptation. *International Jour*nal of Water Resources Development 35: 326–342. https://doi. org/10.1080/07900627.2018.1437713.
- Turley, W.S., and M. Selden. 2019. Reinventing Vietnamese socialism: DOI MOI in comparative perspective. https://doi.org/ 10.4324/9780429304309
- Twilley, R.R., S.J. Bentley, Q. Chen, D.A. Edmonds, S.C. Hagen, N. S.-N. Lam, C.S. Willson, K. Xu, et al. 2016. Co-evolution of wetland landscapes, flooding, and human settlement in the Mississippi River Delta Plain. Sustainability Science 11: 711–731. https://doi.org/10.1007/s11625-016-0374-4.
- van de Leemput, I.A., T.P. Hughes, E.H. van Nes, and M. Scheffer. 2016. Multiple feedbacks and the prevalence of alternate stable states on coral reefs. *Coral Reefs* 35: 857–865. https://doi.org/10.1007/s00338-016-1439-7.
- van Ginkel, K.C.H., W.J.W. Botzen, M. Haasnoot, G. Bachner, K.W. Steininger, J. Hinkel, P. Watkiss, E. Boere, et al. 2020. Climate change induced socio-economic tipping points: Review and stakeholder consultation for policy relevant research. *Environmental Research Letters* 15: 023001. https://doi.org/10.1088/1748-9326/ab6395.
- Van Kien, N., N.H. Han, and R. Cramb. 2020. Trends in rice-based farming systems in the Mekong Delta. In White gold: The commercialisation of rice farming in the Lower Mekong Basin. https://doi.org/10.1007/978-981-15-0998-8 17.
- Van Tho, N. 2022. Salinity intrusion in the Vietnamese Mekong Delta, a threat: Possible causes, effects on people's life and production, and temporary solutions and adaptable strategies, 1– 10. https://doi.org/10.1007/978-3-031-07500-1_1.
- Wang, R., J.A. Dearing, P.G. Langdon, E. Zhang, X. Yang, V. Dakos, and M. Scheffer. 2012. Flickering gives early warning signals of a critical transition to a eutrophic lake state. *Nature* 492: 419– 422. https://doi.org/10.1038/nature11655.
- Washington, H., G. Chapron, H. Kopnina, P. Curry, J. Gray, and J.J. Piccolo. 2018. Foregrounding ecojustice in conservation. *Biological Conservation* 228: 367–374. https://doi.org/10.1016/j.biocon.2018.09.011.
- Wesselink, A., O. Fritsch, and J. Paavola. 2020. Earth system governance for transformation towards sustainable deltas: What does research into socio-eco-technological systems tell us? Earth System Governance. https://doi.org/10.1016/j.esg.2020.100062.
- Willcock, S., G.S. Cooper, J. Addy, and J.A. Dearing. 2023. Earlier collapse of Anthropocene ecosystems driven by multiple faster and noisier drivers. *Nature Sustainability*. https://doi.org/ 10.1038/s41893-023-01157-x.
- Winkelmann, R., J.F. Donges, E.K. Smith, M. Milkoreit, C. Eder, J. Heitzig, A. Katsanidou, M. Wiedermann, et al. 2022. Social tipping processes towards climate action: A conceptual framework. *Ecological Economics* 192: 107242. https://doi.org/10.1016/j.ecolecon.2021.107242.

- Wright, K., M. Hiatt, and P. Passalacqua. 2018. Hydrological connectivity in vegetated river deltas: The importance of patchiness below a threshold. *Geophysical Research Letters* 45: 10416–10427. https://doi.org/10.1029/2018GL079183.
- Xu, K., S.J. Bentley, J.W. Day, and A.M. Freeman. 2019. A review of sediment diversion in the Mississippi River Deltaic Plain. *Estuarine, Coastal and Shelf Science* 225: 106241. https://doi. org/10.1016/j.ecss.2019.05.023.
- Yáñez-Arancibia, A., and J.W. Day. 2004. Environmental sub-regions in the Gulf of Mexico coastal zone: The ecosystem approach as an integrated management tool. *Ocean and Coastal Management* 47: 727–757. https://doi.org/10.1016/j.ocecoaman.2004.12.010.
- Zăinescu, F., E. Anthony, A. Vespremeanu-Stroe, M. Besset, and F. Tătui. 2023. Concerns about data linking delta land gain to human action. *Nature* 614: E20–E25. https://doi.org/10.1038/s41586-022-05624-x.
- Zevenbergen, C., S.A. Khan, J. van Alphen, C. Terwisscha van Scheltinga, and W. Veerbeek. 2018. Adaptive delta management: A comparison between the Netherlands and Bangladesh Delta Program. *International Journal of River Basin Manage*ment. https://doi.org/10.1080/15715124.2018.1433185.

Publisher's Note Springer Nature remains neutral with regard to jurisdictional claims in published maps and institutional affiliations.

AUTHOR BIOGRAPHIES

Emilie Cremin () is Post-doc Research Associate at the University of Glasgow and a UKRI GCRF Living Deltas Hub Member. With a background in environmental geography, her research interests include river governance and agricultural policies, hazards and disasters monitoring using GIS and remote sensing, social-ecological systems' vulnerabilities and resilience using statistics, risk assessments, development studies, and political ecology. She also has years of ethnoecological experience involving research on communities' ecological knowledge applied to adaptation to environmental dynamics and changes along rivers and delta's social–ecological systems in India, Bangladesh, Vietnam, and France.

Address: School of Social and Environmental Studies, The University of Glasgow, Dumfries Campus, Rutherford/McCowan Building, Crichton University Campus, Dumfries DG1 4ZL, Scotland, UK. e-mail: emilie.cremin@gmail.com; emilie.cremin@glasgow.ac.uk

Cai J. T. Ladd is Lecturer at the University of Swansea, former Postdoctoral Research Associate and a UKRI GCRF Living Deltas Research Hub Member. His research examines how environmental, ecological, and social processes interact across local and regional scales to shape coastal wetlands and the communities that rely on them. His work crosses disciplines of biogeomorphology, socio-ecological resilience, and ecosystem service sustainability using methods in hydrology, geomorphology, and spatial statistics.

Address: School of Geography and Earth Science, University of Glasgow, Glasgow, UK.

Address: University of Swansea, Swansea, UK.

 $e\hbox{-mail: } c.j.t.ladd@swansea.ac.uk$

Thorsten Balke As a Landscape Ecologist and Geographer, Thorsten is keen to improve process understanding of dynamic landscapes and plant communities at various spatial and temporal scales. My research group adopts a holistic and multidisciplinary approach to better understand the linkages between ecological, geomorphological/hydrological, and anthropogenic processes in coastal and riparian landscapes. Our research output aims to help designing and implementing scalable Nature-based Solutions at land–water interfaces.



Address: School of Geography and Earth Science, University of

Glasgow, Glasgow, UK.

e-mail: Thorsten.Balke@glasgow.ac.uk

Sumana Banerjee is a research project manager for the Indian Sundarban and the GBM-I delta for the UKRI GCRF Living Deltas Hub. Based at Yadavpur, she has an educational background in Comparative Literature. Having worked in the capacity of the Project Coordinator in the IDRC-DFID funded DECCMA project and the Living Deltas Hub from 2019-2024, she is interested in climate change research in deltas, with a focus on migration, adaptation, and gender. A PRINCE2 certified Project manager, she enjoys Research Project Management which opens doors for further learning.

Address: School of Oceanographic Studies, Jadavpur University, Kolkata, India.

e-mail: sumana.ju.ld@gmail.com

Ly H. Bui has been a Senior Researcher at VNU-CRES for 20 years. Through various projects, she has multiple experiences working with local authorities, communities, and other civic organisations, such as the Women's Union, Farmers Association, and Youth Union. Ly Bui has focused on sustainable development, the livelihood of rural communities, natural resource management, climate change risk, adaptation, and mitigation in coastal areas. She is a crucial Living Deltas Hub Research Team Member at the Red River Deltas Vietnam from 2019 to 2024.

Address: VNU-Central Institute for Natural Resources and Environmental Studies (VNU-CRES), Vietnam National University (VNU), Hanoi, Vietnam.

e-mail: lybhcres@gmail.com

Tuhin Ghosh is Professor and Present Director of the School of Oceanographic Studies, Jadavpur University, India. He has expertise in coastal geomorphology, disaster management, climate change impacts, adaptation strategies, and human migration. He was a Lead Author of IPCC Special Report on Ocean and Cryosphere Chapter 4: Sea Level Rise and Implications for Low Lying Islands, Coasts and Communities. He is also involved as a Lead Author on Urban Climate Science in UCCRN ARC3.3.

Address: School of Oceanographic Studies, Jadavpur University, Kolkata India

e-mail: tuhin_ghosh@yahoo.com; tuhin.ghosh@jadavpuruniversity.in

Andy Large is Principal Investigator and Director of the UKRI GCRF Living Deltas Hub (www.livingeltas.org) funded by UK Government through their Global Challenges Research Fund (GCRF), which is one of just 12 interdisciplinary research Hubs funded by the UK Government through their Global Challenges Research Fund (2019-2024). Andy Large is also Professor of River Science in the School of Geography, Politics and Sociology at Newcastle University. Working in equitable partnership with delta communities, researchers, government ministries, international agencies, NGOs CSOs, and with a focus on the impacts of climate change on delta society and mitigation measures, the Living Deltas Hub co-produces knowledge and shares expertise to develop innovative and sustainable solutions to growing environmental issues on some of the world's most vulnerable mega deltas. The central aim for Living Deltas is to help Vietnam, India, and Bangladesh raise delta livelihoods and enhance delta resilience with the intended outcomes being more sustainable delta futures and better achievement of the SDGs in delta-specific contexts. Andy has over 30 years of expertise in river ecosystems, with a focus on how extreme events affect catchment vulnerability and resilience. His research develops novel approaches to quantifying river geomorphology, social and physical effects of flooding, and assessing how rivers benefit society through ecosystem services.

Address: School of Geography, Politics and Sociology, Newcastle University, Newcastle upon Tyne, UK.

e-mail: andy.large@newcastle.ac.ukhttps://www.livingdeltas.org/

Hue Thi Van Le is Professor at the Central Institute for Natural Resources and Environmental Studies (VNU-CRES), Vietnam National University (VNU), Hanoi. Dr. Le's research focuses on natural resource management, land tenure, and gender. Her scholarship examines the differentiating effects of macro policy and how social differentiation, and power relations affect the way in which different classes of people use the resources and income that each class earns from forest-related resources. She has published numerous books and articles in international journals, including a recent book from Springer Press: 'Competing for Land, Mangroves and Marine Resources in Coastal Vietnam'.

Address: VNU-Central Institute for Natural Resources and Environmental Studies (VNU-CRES), Vietnam National University (VNU), Hanoi, Vietnam.

e-mail: thivanhue@gmail.com; lehue@vnu.edu.vn

Kien V. Nguyen is the Living Deltas Hub's Local Lead at Climate Change Institute—An Giang University, Vietnam National University Ho Chi Minh City, Vietnam and the Adjunct Associate Professor at School of Medicine and Dentistry, Griffith University, Gold Coast, QLD 4222, Australia; and Director of Mekong Organics PTY LTD, Canberra ACT Australia

Address: Australian National University, Canberra, Australia. e-mail: kienanu@gmail.com

Lan X. Nguyen is the Manager of the Center of Monitoring and Technology Environment Resources and a Research Assistant Living Deltas Hub Member. With a background in Environment and Natural Resources, her research interests include quality habitat, risk assessments, ecological techniques, and water quality. She also has years of social experience involving research on the changing of environment and the adaption of the Mekong Delta people.

Address: Research Center for Rural Development, An Giang University, An Giang, Vietnam.

e-mail: xuan.lan82@gmail.com; lanp0722002@gstudent.ctu.edu.vn

Tanh T. N. Nguyen is the Director of Climate Change Institute, and a Faculty and Dean of Engineering, Technology, and Environment at An Giang University (AGU), Vietnam National University-Ho Chi Minh City (VNU-HCM). Dr. Nguyen is also an Invited Scientist on Crop and Greenhouse Gas Modelling at the Institute of Meteorology and Climate Research Atmospheric Environmental Research (IMK-IFU), Karlsruhe Institute of Technology (KIT), Garmisch-Partenkirchen, Germany. As the AgMIP-Vietnam + Lead, Dr. Nguyen is helping enhance collaborations for ecological and food security/conservation, particularly in the region Vietnam+. Dr. Nguyen has experience in various roles including research PI/Co-PI, consultants for companies and NGOs, academic and managerial advisor, academic reviewer, trainer, innovative contest judge, research contractor, and data analyst.

Address: Research Center for Rural Development, An Giang University, An Giang, Vietnam.

e-mail: ntntanh@agu.edu.vn

Vinh Nguyen is currently pursuing a Ph.D in environmental engineering at Korea University, South Korea. Her research focuses on alternative energy generation and biodiversity conservation. Her research interests also include plant-based microbial fuel cells and anaerobic digestion.

Address: VNU-Central Institute for Natural Resources and



Environmental Studies (VNU-CRES), Vietnam National University (VNU), Hanoi, Vietnam.

e-mail: vinhnguyensk@korea.ac.kr

Indrajit Pal is Associate Professor and the chair of the Disaster Preparedness, Mitigation and Management (DPMM) Academic Program at the Asian Institute of Technology, Thailand. Dr. Pal is Deputy Director of the Research Center "South- and Southeast Asia Multi-disciplinary Applied Research Network on Transforming Societies of Global South (SMARTS)" in Asian Institute of Technology, Thailand. He has more than 18 years of experience in research, teaching, training, advocacy, and consultancy primarily focused on disaster risk governance, incident command systems, hazard and risk assessment, community-based disaster risk management, public health risk, disaster resilience, and DRR Education.

Address: Disaster Preparedness, Mitigation and Management, Asian Institute of Technology, Pathum Thani, Thailand.

e-mail: indrajit-pal@ait.ac.th; indrajit.pal@gmail.com

Sylvia Szabo is Senior Researcher at Dongguk University, South Korea, Ostrom Center for the Advanced Study of Natural Resources Governance (OCeAN). Sylvia's research focuses on human well-being, social equity, and human–environment interactions in low and middle-income countries. Previously, she worked at Save the Children, the University of Southampton, and the Global Fund to Fight AIDS, Tuberculosis and Malaria. She also consulted for the Food and Agriculture Organization of the United Nations. She is a former member of the UKRI GCRF Living Deltas Hub.

Address: Bangladesh University of Engineering and Technology, Dhaka, Bangladesh.

Address: Department of Development and Sustainability, Dongguk University, Seoul, South Korea.

Address: Ostrom Center for the Advanced Study in Natural-Resource-Governance, Pathum Thani, Thailand.

e-mail: sylviaszabo.dev@gmail.com

Ha Tran is Head of the Department at School of Social Sciences and Humanities, Can tho University, Viet Nam. Her research focuses on fisheries, farming Systems, fisheries management and shrimp farming in the Mekong River Delta, Vietnam.

Address: Can Tho University, Can Tho, Vietnam.

e-mail: ttpha@ctu.edu.vn

Zita Sebesvari Dr. Sebesvari is Deputy Director of United Nations University, Institute for Environment and Human Security and leads the Department Risk and Adaptation. Her research focuses on interconnected disaster risks, social–ecological risk assessments,

ecosystem-based disaster risk reduction (Eco-DRR), and ecosystem-based adaptation (EbA), with a focus on low-lying coastal areas, such as river deltas. She co-leads the UKRI GCRF Living Deltas Hub's workpackage 5 to develop improved delta-level SDG monitoring. *Address:* United Nations University, Institute for Environment and

Human Security, Bonn, Germany. e-mail: sebesyari@ehs.unu.edu

Shah Alam Khan Prof Khan is a Coastal and Urban Water Management Expert having more than 20 years of experience in research and teaching along with a strong track record of developing, managing, and implementing consulting and capacity-building projects. His advanced training and collaborative work with global multidisciplinary partners in multi-cultural settings in several countries led him to develop a broader interdisciplinary understanding of coastal and urban water challenges and placed him among the leading scientists having the capacity to integrate methods and approaches from various disciplines including water engineering, natural sciences, social sciences, spatial planning, and landscape architecture. In his research, Prof. Khan explores critical issues related to water-, nature- and climate-sensitive infrastructure, urban flooding, sustainable urban and coastal development, adaptive water management, adaptation pathways and tipping points, decision making under uncertainty, community resilience, and inclusive planning and governance.

Address: Bangladesh University of Engineering and Technology, Dhaka, Bangladesh.

e-mail: msakhan.buet@gmail.com

Fabrice G. Renaud is Head of the School of Social and Environmental Sustainability, University of Glasgow, where he is also Professor of Environmental Risk and Community Resilience. His research interests include vulnerability and risk assessment of socialecological systems exposed to natural hazards. He focuses primarily on hydro-meteorological hazards and on the understanding the multiple roles ecosystems play in terms of disaster risk reduction and climate change adaptation, particularly from the perspectives of local communities. Other foci include the resilience of coastal and deltaic social-ecological systems including water pollution and risks to people and ecosystems. He co-leads the UKRI GCRF Living Deltas Hub project's workpackage 4 "Delta-level interventions to respond to and mitigate against foreseeable coastal system tipping points". Address: School of Social and Environmental Studies, The University of Glasgow, Dumfries Campus, Rutherford/McCowan Building, Crichton University Campus, Dumfries DG1 4ZL, Scotland, UK. e-mail: Fabrice.Renaud@glasgow.ac.uk